### CITY OF CHARLOTTESVILLE, VIRGINIA CITY COUNCIL AGENDA



Agenda Date: July 19, 2021

Action Required: Vote on Resolution

Presenter: Kyle Kling, Transportation Project Manager

Owen Peery, RK&K Amy Samberg, RK&K

Staff Contacts: David Brown, Director of Public Works

Tony Edwards, Development Services Manager Kyle Kling, Transportation Project Manager

Title: Fontaine Avenue Streetscape Project –

**Resolution Approving Findings of Design Public Hearing** 

<u>Background</u>: The Design Public Hearing for the Fontaine Avenue Streetscape project was held on Wednesday, May 12, 2021 in a virtual setting, hosted by the City of Charlottesville Office of Communications. The meeting was advertised using the following methods:

- 1) Daily Progress Advertisement Sunday, April 11 and Wednesday, May 5.
- 2) Direct Mailing 134 to "Current Residents" + 45 "Owners"
- 3) Certified Mailing to Impacted Property Owners (as well as Invitation to Meet)
- 4) Emailed Citywide mailing list as well as Project mailing list
- 5) Announcement made at City Council Meetings
- 6) Updated Project Website's Main Page
- 7) Variable Message Sign used on Project Corridor for one week before meeting
- 8) Posted Notices in neighboring businesses

Project plans, detailed displays, environmental documents and other required project materials were available for public review on the project website beginning April 21. Forty-two persons attended the virtual public hearing. The Design Public Hearing began at 6:00pm with a project presentation and informal question and answer session between members of the public and the project team. This session lasted for 45 minutes. A copy of the meeting materials can be found on the project webpage, www.Fontainestreetscape.com. The formal Public Hearing began at 6:50 PM. From 6:50pm until shortly after 7:05pm public speakers shared comments related to the project. Four citizens spoke during the hearing.

Additionally, 5 citizens provided comment forms and 18 provided written comments via e-mail and 1 provided written correspondence and responses. All public comments received between

April 21 and May 13, 2021 have been included in a table with project team responses as well as a summary of all comment forms received (Attachment 2). Comments have been addressed by the project team and these responses have been posted to the project website, including the original comment forms that were submitted.

**Discussion:** After an extensive public involvement process, City Council approved a Preferred Conceptual Design for the Fontaine Avenue Streetscape project on January 6, 2020 and authorized commencement of final design. As a result, the project team has refined the Preferred Conceptual Design in preparation of the Design Public Hearing. The hearing was held to solicit public comment on the major design features (bicycle and pedestrian facilities, roadway configuration, landscaping) as well as anticipated temporary and permanent impacts on adjacent property owners and the completed environmental document.

No comments were received regarding the environmental document which is not surprising given the existing built environment and that this project is proposing modifications to the existing streetscape. No additional environment impacts are expected with this project and the project team will be producing construction documents to ensure the contractor follows current requirements for proper environmental compliance and maintains proper site controls (ex. erosion and sediment control protections).

The project team appreciates all of the comments offered by the public and has responded to each comment in Attachment 2. Several comments complimented the public process, overall project and expressed the feeling that participants were heard during the process.

Alignment with City Council's Vision Areas and Strategic Plan: Advancing the Fontaine Avenue Streetscape project upholds the City's commitment to create "a connected community" by improving upon our existing transportation infrastructure. In addition, it would contribute to Goal 3 of the Strategic Plan, Beautiful Environment; 3.1 Engage in robust and context sensitive urban planning and implementation; 3.2 Provide reliable and high quality infrastructure and 3.3 Provide a variety of transportation and mobility options.

#### **Community Engagement:**

To help guide the project, the City appointed a project Steering Committee. The process also involves coordination with the following City Council appointed stakeholder groups:

- PLACE Design Task Force
- Planning Commission

The City of Charlottesville and project design team have provided multiple opportunities for the public to provide input into the plan development process. These include:

- A project website
- An on-line survey
- Two Public Open Houses
- One Design Public Hearing

- Five Steering Committee Meetings
- Two meetings with the PLACE Design Task Force
- Planning Commission Work Session
- Planning Commission Meeting
- City Council Meeting

Each of the above meetings have been open to the public and all information is recorded and can be found at <a href="https://www.fontainestreetscape.com">www.fontainestreetscape.com</a>, however a summary of each event is below:

### **Project Website:**

The Project website (<u>www.fontainestreetscape.com</u>) contains information that has been presented to date as part of the process. Information presented includes:

- Project background
- Project schedule
- A "Public Events" page that provides the presentations from Public Open Houses, Steering Committee, Planning Commission, and PLACE, as well as feedback received
- A contact form
- A "Resources" page with links to studies and guidelines

Between September 2018 and June 14, 2021, the project website has logged over 71,534 page views.

### Community Event 1: Public Open House, January 31, 2019

The first Public Workshop was held on January 31<sup>st</sup> at the Virginia Department of Forestry from 5:30 PM to 7:30 PM. The event was set up as an interactive workshop designed to provide information and gather input on the Fontaine Streetscape project. Presentation boards were set up around the room to display key project information, as well as options on various design elements for public input. A board enabled participants to identify areas of concern along the corridor, along with suggestions on improvements. A comment form was also distributed gathering information on how people use the corridor, their needs, and how to prioritize future conditions.

The comment form was available on the project website, <u>www.fontainestreetscape.com</u>, from January 31, 2019 to February 15, 2019 to enable people unable to make the meeting to participate. Mail in comments were also received by the City. The following feedback as summarized from the meeting:

**Problematic Existing Conditions:** 

- Want safe pedestrian connection at Piedmont/ Appletree/ Mimosa
- Add/ widen sidewalks is desired
- Site distances onto Fontaine are currently poor

- More green space/ trees and/ or maintain existing tree canopy
- Safety for bicycles is needed

### Current Conditions in the Neighborhood:

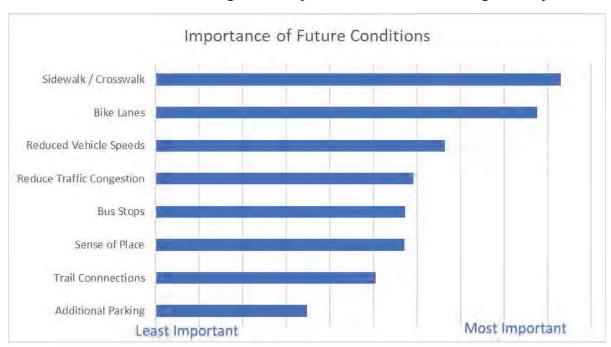
- Biking is dangerous
- On street parking is not a neighborhood benefit (Primarily used by UVA)
- Site distances onto the street

### Design Development Recommendations:

- Want safe pedestrian connection at Piedmont/ Appletree/ Mimosa
- Avoid reducing existing front lawns; Maintain existing Right-of-Way
- Include streetlighting
- Follow Streets that Work guidelines
- Include protected bike lanes
- Consider how to best utilize the paper alleys (parking or access)
- Preserve trees and include green infrastructure

### Additional Information to Include at Future Meetings:

- Coordinate with the County to include Fontaine Research Park and the Route 29 ramps
- Is UVA contributing to the solution?
- Will Environmental Assessments be completed?
- Production of sections, noting that multiple sections for the street might be required

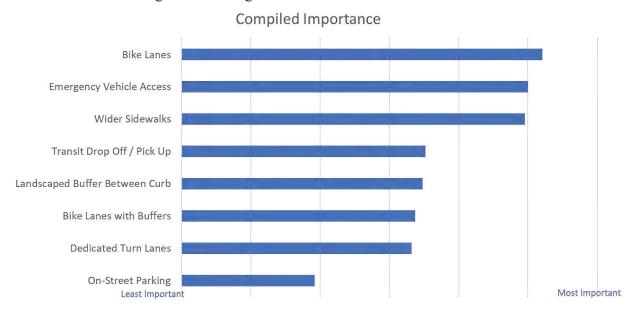


The full summary document from the meeting can be found on the project website.

### Community Event 2: Public Open House, April 18, 2019

The project team held a Public Open House on April 18, 2019, at the Fire Station located on Fontaine Avenue from 5:30 PM to 7:00 PM. This meeting content reviewed the feedback from the first Public Open House, and presented initial cross sections for comment. The common feedback from the comment form and meeting feedback for this meeting was that users wanted to see trees and green infrastructure, as well as safer/wider sidewalks. Placing a priority on maintaining existing property features and making parking more efficient was also frequently mentioned.

The comment form was available between April 18, 2019 and May 3, 2019 and produced feedback demonstrating the following:



A full summary sheet of the feedback received can be found on the project website, <a href="https://www.fontainestreetscape.com">www.fontainestreetscape.com</a>.

### **Steering Committee and Stakeholder Meetings**

Throughout the process, the design team collaborated with the Steering Committee and various other boards, committees and agencies to receive input and feedback during the design process. Steering committee meetings were open to the public. Meetings with groups took place on the following dates:

- Steering Committee:
  - o November 15, 2018
  - o February 28, 2019
  - o March 25, 2019
  - o September 17, 2019
- PLACE:
  - o March 14, 2019
  - o July 18, 2019

Meeting agendas and summaries can be found under the "Public Events" tab on the project website <a href="www.fontainestreetscape.com">www.fontainestreetscape.com</a>. Additionally, a Technical Committee was formed which is comprised of representatives from appropriate City departments. The Technical Committee held meetings on the project on February 25, 2019, and June 21, 2019. The Technical Committee members validated information provided from the public, and ensured it was technical feasible in accordance with City standards.

### **Planning Commission & City Council:**

The project was presented to the Planning Commission on December 10, 2019. Pursuant to Virginia Code section 15.2-2232, the Planning Commission voted to recommend approval of compliance with the Comprehensive Plan.

The project was presented to the City Council on January 6, 2020. a resolution was passed Confirming Conformance with City's Comprehensive Plan & Authorization to Commence Final Design was granted.

### **Budgetary Impact:**

The preferred Conceptual Design Concept are slightly above the established budget comprised of a combination of State and Federal funding sources. The cost estimates for construction elements needed for the project including a retaining wall, and roadway construction are higher than the cost estimate completing during the scoping of the project. The design team is working to identify opportunities to reduce construction costs.

#### **Recommendation:**

Staff recommends approval of the major design features as shown at the Design Public Hearing

### **Alternatives**:

None.

### **Attachments:**

- Resolution Approving Findings of Design Public Hearing
- Copy of Presentation
- Design Public Hearing Summary

# RESOLUTION FONTAINE AVENUE STREETSCAPE PROJECT DESIGN PUBLIC HEARING APPROVAL

WHEREAS, a Design Public Hearing was conducted on May 12, 2021 in the City of Charlottesville by representatives of the City of Charlottesville and the Commonwealth of Virginia Department of Transportation after due and proper notice for the purpose of considering the proposed design of the Fontaine Avenue Streetscape project under State Project: U000-104-296 (UPC 109484) and Federal Project number NHPP-5104(255) in the City of Charlottesville, at which hearing aerial photographs, drawings, environmental documentation and other pertinent information were made available for public inspection in accordance with state and federal requirements; and

**WHEREAS**, all persons and parties in attendance were afforded full opportunity to participate in said public hearing; and

**WHEREAS**, representatives of the City of Charlottesville were present and participated in said hearing; and

**WHEREAS**, the Council had previously requested the Virginia Department of Transportation to program this project; and

WHEREAS, the Council fully deliberated and considered all such matters; now

**THEREFORE BE IT RESOLVED** that the Council of the City of Charlottesville hereby approves the major design features of the proposed project as presented at the Public Hearing.

**BE IT FURTHER RESOLVED** that the City of Charlottesville will acquire and/or furnish all right-of-way necessary for this project and certify the same to the Virginia Department of Transportation and Federal Highway Administration at the appropriate time.

**BE IT FURTHER RESOLVED** that the City Manager is hereby authorized to execute, on behalf of the City of Charlottesville, all necessary agreements required in conjunction with acquiring such rights of way, as well as all other associated standard agreements for construction activities.





# Fontaine Avenue Streetscape Improvements

City Council Meeting
July 19, 2021









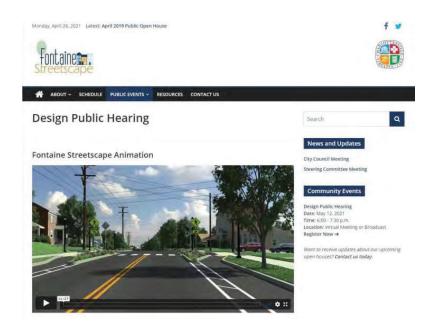


### Agenda





- Project Update
- Design Public Hearing Displays
- Design Public Hearing Feedback
- Recommendations



Note: The complete Design Public Hearing transcript, all public comments and additional project details can be reviewed at the project website: www.fontainestreetscape.com







# Project Update



### **Project Goals**



- Develop a Complete Street
  - Improve Pedestrian, Bicycle, and Transit accommodations
- Increase Safety and Comfort for Pedestrians and Bicyclists
  - Provide a buffer between roadway and bicycle/pedestrian facilities
  - Where feasible, provide physical separation between bicycle/pedestrian facilities
- Beautify the Corridor as a Gateway
  - Provide landscaping and hardscaping materials that provide shade, comfort, safety, and increase the attractiveness of the gateway
- Improve Access and Connections to Local Facilities for All Users
  - Bicyclists
  - Pedestrians
  - Transit
  - UVA Health System Shuttle



# **Project Budget**





PE (Survey, Environmental, Design) = \$1,200,000

RW (Right of Way and Easement

Acquisition, Utility Relocation = \$3,700,000

CN (Construction, Oversight,

Inspection, Contingencies) = \$6,800,000

■ TOTAL PROPOSED PROJECT FUNDING = \$11,700,000

Project Is Fully Funded Through SmartScale (HB2)





# Initial Project Schedule





Fall 2018 Spring 2019

### **CONCEPTUAL DEVELOPMENT**

- Data Collection
- Traffic Analysis
- Alternative Concepts

Spring 2019 Winter 2019

#### PRELIMINARY DESIGN

- •Refine Concepts
- Prepare 30% Plans
- Agency Review

Winter 2019 Summer 2020

### DESIGN DEVELOPMENT

- Prepare 60% Plans
- •Incorporate Feedback

Summer 2021 Winter 2023

### RIGHT OF WAY AND UTILITIES

- Request Right of Way Authorization
- Utility Relocations
- Easements

Summer 2021 Winter 2023

#### FINAL DESIGN

- •Prepare 100% Plans
- Coordinate Bid Package
- Final Agency Review
- •Request Authorization for Construction

Fall 2022 Spring 2023

### ADVERTISEMENT AND BIDDING

- Advertise for Contractor
- •Complete Bidding Process
- Prepare Contract
- Award Contract

Spring 2023

### **CONSTRUCTION PHASE**



### **Meeting Updates**



- 11/15/18 Steering Committee Meeting #1
- 01/31/19 Public Information Meeting #1
- 02/25/19 Technical Committee Meeting #1
- 02/28/19 Steering Committee Meeting #2
- 03/14/19 PLACE Task Force Meeting #1
- 03/25/19 Steering Committee Meeting #3
- 04/18/19 Public Open House #2
- 06/21/19 Technical Committee Meeting #2
- 07/11/19 PLACE Task Force Meeting #2
- 07/23/19 Planning Commission Work Session
- 09/17/19 Steering Committee #4
- 12/10/19 Planning Commission Approval of Comprehensive Plan Compliance
- 01/06/20 City Council Accepted Planning Commission's Recommendation
- 06/25/20 Technical Committee Meeting #3
- 09/14/20 Utility Field Inspection (UFI) Meeting
- 10/20/20 Steering Committee Meeting #5
- 05/12/21 Design Public Hearing
- 07/19/21 City Council Meeting





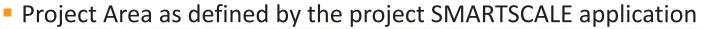


# Design Public Hearing Displays



# **Project Area**












## Recommended Design Concept Overview







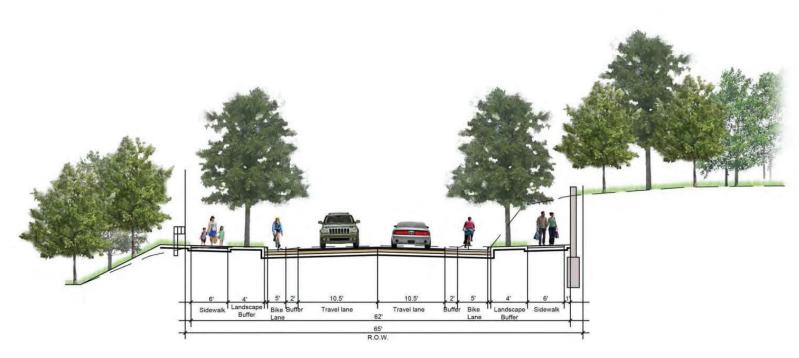




# **Graphic Renderings**







City Limits to Summit Street

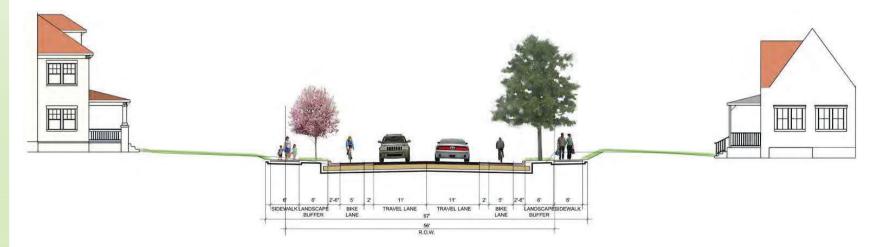




# **Graphic Rendering**







Summit Street to Lewis Street

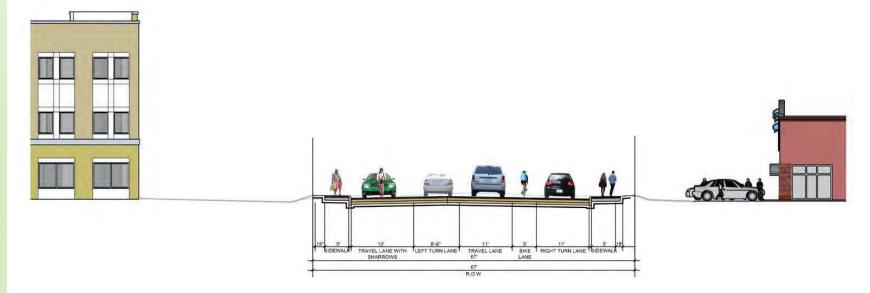




# **Graphic Renderings**







Lewis Street to Jefferson Park Avenue







# Design Public Hearing Feedback



### Design Public Hearing



- Public Feedback:
  - 5 Online Survey Responses
  - 18 Emailed/Called-In Comments
- Highlighted Comments:
  - Ensure safety for bicyclists
  - Maintain access along the corridor
  - Landscaping selections need to fit the context of the corridor
- Summary:
  - No major design features are anticipated to change due to the feedback from the Design Public Hearing
    - ▶ Feedback will be incorporated into the 90% design without change to design intent







# Recommendations



### Recommendations



- Approval of the major design features as shown at the Design Public Hearing
- Request Right-of-Way Authorization from VDOT



# City of Charlottesville Fontaine Avenue Streetscape Improvements





May 2021

**Study Recommendations Virtual Design Public Hearing Summary** 

Submitted by:

### **Table of Contents**

Background	2
Anticipated Schedule	3
Study Area	3
Virtual Design Public Hearing Meeting	4
Notifications	4
Ways of Participation	4
Survey Responses and Comments	5
Contact Information Survey Responses	5
Interest in Study Area Survey Responses	5
Project Elements Survey Responses	6
Safety Conditions Survey Responses	7
Traffic Congestion Conditions Survey Responses	8
Pedestrian Access Conditions Survey Responses	9
Bicycle Access Conditions Survey Responses	10
Open Feedback Survey Responses	11
Project Understanding Survey Responses	12
Next Steps	12

### **Background**

The City of Charlottesville tasked RK&K with studying the Fontaine Avenue corridor between the City limits and the intersection of Jefferson Park Avenue in a project known as the Fontaine Avenue Streetscape Improvements (Fontaine Streetscape). On May 12, 2021, a virtual Design Public Hearing was held to inform the public about the progress that has been made on the project and the next steps forward. The presentation featured a review of the project goals, as shown below, an overall review of the project, updated renderings of the corridor and the next steps for the project. The project goals are to:



Figure 1: Example of project website

- Make a Complete Street
- Increase Safety and Comfort for Pedestrians and Bicyclists
- Beautify the Corridor as a Gateway
- Improve Access and Connections to Local Facilities for All Users

The project team has participated in 16 public meetings leading up to the Design Public Hearing. Notable meetings include the Approval of the Comprehensive Plan Compliance at the December 2019 Planning Commission Meeting and the Acceptance of the Planning Commission's Recommendation at the January 2020 City Council meeting.

Detailed renderings of the corridor, such as the one shown in Figure 2 below, were included in the presentation, along with a rendered video of the proposed conditions along Fontaine Avenue. Updated cross sections for the three areas of the project (City Limits to Summit Street, Summit Street to Lewis Street, and Lewis Street to Jefferson Park Avenue) were also included with a discussion of the minor changes that were made since the last Public Open House.



Figure 2: Rendering of the proposed Fontaine Avenue corridor

The next steps for the Fontaine Streetscape project include going to City Council in the summer of 2021 for approval of the Design Public Hearing Findings and obtaining authorization from the Virginia Department of Transportation (VDOT) for right-of-way. In early 2022, the RK&K team will begin the right-of-way phase, pending VDOT authorization, and submit 90% drawings.

### **Anticipated Schedule**



### **Study Area**



Figure 3: Study Area graphical representation

The study area is focused along Fontaine Avenue between the City Limits and the intersection with Jefferson Park Avenue.

### **Virtual Design Public Hearing Meeting**

The purpose of the virtual Design Public Hearing meeting was to provide an update on the study and to solicit public input on options being considered for further analysis. The City of Charlottesville asked the community to view the contents of the project website, which hosts the presentation of the virtual public information meeting. An online survey was used to gather public feedback. The comment period was available from April 28 through May 26, 2021. The comments received up to May 31, 2021 were included in the summary.



Figure 4: First page of virtual public meeting presentation

### **Notifications**

The public Design Public Hearing meeting and survey were publicized through the following channels:

- Project Website: www.fontainestreetscape.com
- Daily Progress
- Message Board near Fontaine Avenue Fire Station #10
- City of Charlottesville social media pages
- Project brochures distributed to businesses along the corridor
- Email to City leadership groups, boards, and commissions

### **Ways of Participation**

The following comment methods were used to solicit input during the existing conditions phase:

- Online Survey
- E-mail: klingk@charlottesville.gov
- Mail: City of Charlottesville, Neighborhood Development Services, Attn: Kyle Kling, PO Box 911, Charlottesville, VA 22902
- The deadline for public comments was May 26, 2021

### **Survey Responses and Comments**

The study team received 5 online survey responses and 18 emailed or called-in public comments. Public comments are included in Appendix F. Representative comments below highlight key themes heard from the community and during the Public Hearing.

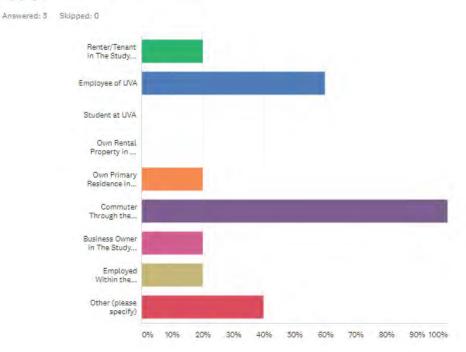
### **Contact Information Survey Responses**

The first question of the survey asked respondents to provide their basic contact information. 5 people completed this question by answer, at a minimum, their name and zip code. The information collected from this question will not be shared as part of this survey to protect the privacy of respondents.

### **Interest in Study Area Survey Responses**

There was a variety of users who participated in the survey, with the most common interest from commuters through the corridor.

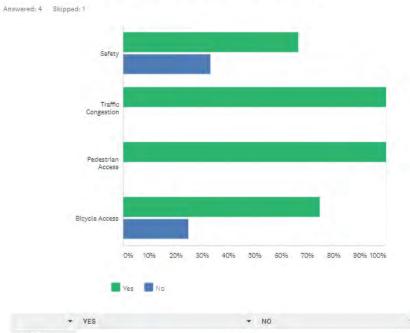
Check those that best describe your interest in the study area (select all that apply):




ANSWER CHOICES		RESPONSES	
▼ Renter/Tenant in The Study Area		20.00%	1
▼ Employee of UVA		60.00%	3
▼ Student at UVA		0.00%	0
Own Rental Property in The Study Area		0.00%	0
Own Primary Residence in The Study Area		20.00%	1
<ul> <li>Commuter Through the Study Area</li> </ul>		100.00%	Б
▼ Business Owner in The Study Area		20.00%	1
◆ Employed Within the Study Area		20.00%	1
▼ Other (please specify)	Responses	40.00%	2
Total Respondents: 5			

### **Project Elements Survey Responses**

Has the project adequately addressed the following items?



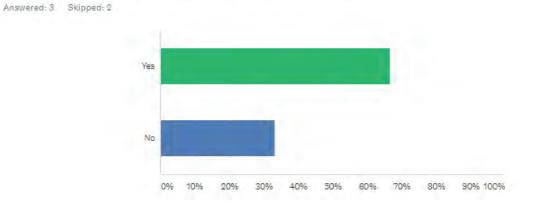


### **Comments**

- I cannot find the proposed plans, so I'm not sure what changes are proposed
- I'd say all of these are "yes, but" responses.

### **Safety Conditions Survey Responses**

Has the project adequately addressed Safety?



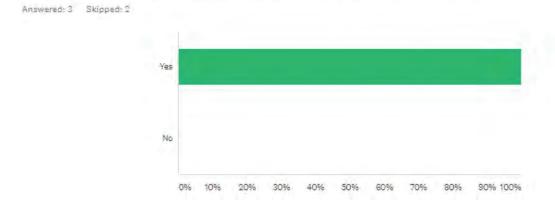


### **Comments**

- Safety has been addressed adequately but only just. The protected intersections are great. A
  speed limit reduction to 30 or 25 mph would address safety more than adequately. Continuous
  sidewalks across side streets at intersections (i.e., raised streets and bike lanes at crosswalks
  rather than sidewalks dipping down to street level, emphasizing the primacy of the pedestrian
  and the need for cars to slow as they turn) would be a truly groundbreaking, Vision Zero-level
  safety improvement. Vehicles do not stop for designated crossings
- People cycling should be better protected from people driving by adding curbs or posts to the bike buffer. Traffic backs up with school pick up and drop off and fire station emergencies

#### **Traffic Congestion Conditions Survey Responses**

Has the project adequately addressed Traffic Congestion?



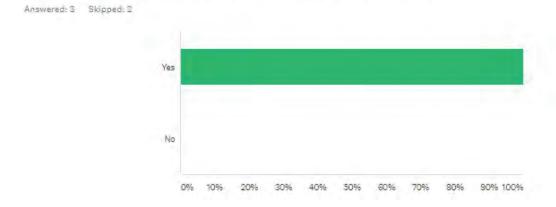
ANSWER CHOICES	▼ RESPONSES	
▼ Yes	100.00%	3
→ No:	0.00%	0
TOTAL		3
Comments (2)		

#### **Comments**

- I hope so! Traffic congestion is a major problem!
- Chasing congestion through widening would not help in this corridor. The multimodal improvements will provide alternatives to vehicle travel that do not exist today, offering opportunities to relieve congestion more broadly than in this corridor alone.

### **Pedestrian Access Conditions Survey Responses**

Has the project adequately addressed Pedestrian Access?



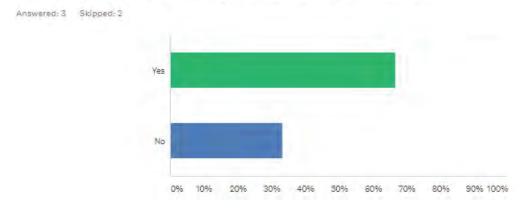


#### **Comments**

• But what happens on the west side, exactly? Can the south side sidewalk improvement be extended west of Westerly to where the road widens out?

#### **Bicycle Access Conditions Survey Responses**

Has the project adequately addressed Bicycle Access?





#### **Comments**

- But what happens on the west side, exactly? Can the eastbound bike lane begin west of
  Westerly? The westbound bike lane buffer should be dashed as shown in the overview image,
  not as is shown on the 60% plan sheet. (I guess the plan sheet is outdated, since its striping plan
  page later in the PDF omits this bike lane entirely west of Mimosa...?) Also, eastbound
  approaching Maury, the bike lane lines should be dashed where the right turn lane begins, and
  green conflict zone markings should be added.
- Bike lanes are non continuous in west bound direction, protected lanes would better promote cycling among risk averse people

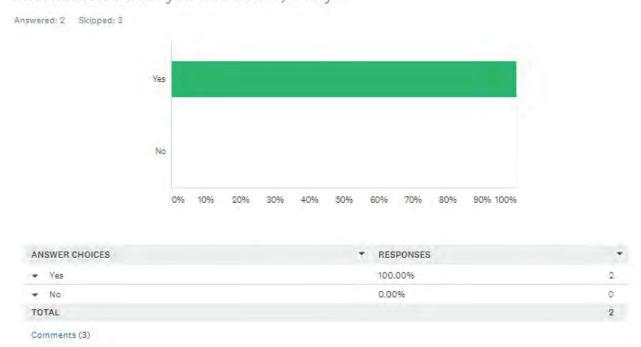
#### **Open Feedback Survey Responses**

#### **Comments**

- I cannot find proposed plans for the project. Thus I'm not sure what changes are proposed for the Fontaine Corridor. In general, however, I'd like to point out that the most significant current problem on Fontaine is vehicular congestion, particularly in the morning and late afternoon when commuters are driving to and from work. I walk daily in the neighborhood and I'm also a cyclist, so I'm supportive of efforts to provide improvements to accommodate pedestrians and bicycles. However, I believe it will be extremely undesirable for any changes to result in additional vehicular congestion along Fontaine Avenue.
- First, thank you for the thoughtful design. This is very exciting for the neighborhood. You have done great work to balance the modes within the ROW. I have just a few brief comments/ideas to consider in final design: 1) There is a path on the west end of the study area (south side of Fontaine). Is there a way to link this to the bike lane? What are the county's long-term plans? I wonder if they are envisioning this as a true shared use path in the future. In which case, it would be ideal to allow it to link to the proposed bike lane somehow, rather than having a short gap there. 2) At Piedmont Avenue, did you give consideration to a pedestrian median refuge island? Would it be possible to have one if the islands that channel the bicycle lanes were removed? Where tradeoffs are needed, I would prefer to see the pedestrians prioritized over bicycles (although both are important and I understand it's a challenge to squeeze everything within the ROW). 3) The intersection of Fontaine and Maury/JPA is in my opinion the most challenging for bikes and pedestrians in the study area, and maybe in the entire neighborhood. The west side crosswalk is diagonal, increasing its length. It also can be a long wait time for pedestrian to get the signal to cross. A few ideas to consider in final design are: - A bike box for eastbound bikes turning to Maury. - Tightening of the turning radius to slow traffic. -Straightening of the existing crosswalk to shorten the distance. - Depict the crosswalk on the next iteration of plans. - Consider a combined thru/right turn lane for east bound Fontaine traffic at JPA. This would shorten the crossing distance and perhaps allow for a median refuge island. While it may not be an ideal situation for vehicular traffic, I feel pedestrians should be the emphasis in this area. Thanks again. Great work thus far.
- This is a good project, and I support it as presented. With a few other improvements as noted, it could be a great project (but would probably go over budget).
- I would ask all decision makers to consider biking this stretch of road from Fontaine to UVA during busy hours and ask themselves if they feel safe, and would they let their families bike there.

#### **Project Understanding Survey Responses**

Did this meeting help you understand the project better? What other information would you like to see, if any?



#### **Comments**

- I could not attend the meeting. I'd like to see proposed plans for the project.
- The drive through animation is fantastic
- Kyle's face is great and all, but keeping the sketch on the screen after the video finished might have been more helpful for folks to refer back to during questions. Great job!

#### **Design Team Responses**

The Design Team's responses to public comments are included in Appendix F.

#### **Next Steps**

The next steps for the Fontaine Streetscape project include going to City Council in the summer of 2021 for approval of the Design Public Hearing Findings and obtaining authorization from the Virginia Department of Transportation (VDOT) for right-of-way. In early 2022, the RK&K team will begin the right-of-way phase, pending VDOT authorization, and submit 90% drawings.

# City of Charlottesville Fontaine Avenue Streetscape Improvements



### **APPENDIX A:**

**Public Design Hearing Advertisement** 

#### **Legal Notices**







#### DESIGN PUBLIC HEARING

#### Fontaine Avenue Streetscape

State Project: U000-104-296 (UPC 109484); Federal Project: NHPP-5104(255)

Wednesday, May 12, 2021

Presentation/Informal Q&A: 6:00 PM to 6:30 PM Hearing: 6:30 PM to 7:30 PM

Virtual- Register at https://www.charlottesville.gov/zoom

Come see the latest plans for the Fontaine Avenue Streetscape Project, The purpose of this project is to construct multimodal streetscape improvements along Fontaine Avenue, extending from the City Limits near Westerly Avenue to the intersection of Fontaine Avenue and Jefferson Park Avenue, nearly one half of a mile in length:

You will be able to review the proposed project plans depicting the major design features and the National Environmental Policy Act (NEPA) documentation that has been prepared for this project. The environmental document will be available for review and comment for 30 days beginning April 21, 2021. In compliance with the National Historic Preservation Act, Section 106 and 36 CFR Part 800, information concerning the potential effects of the proposed project on properties listed in or eligible for listing in the National Register of Historic Places is provided in the environmental documentation.

Project materials will be reviewed during the Design Public Hearing. They can also be reviewed on the project web site, www.fontainestreetscape.com or in person by appointment beginning April 21. Appointments can be scheduled by contacting Kyle Kling, Transportation Project Manager, at (434) 970-3394 or via email to klingk@charlottesville gov.

Property impact information, relocation assistance policies and tentative construction schedules are also available for your review. Maps, drawings and renderings will also be made available at the public hearing. Meeting materials, including copies of the presentation, will also be available at the project website www.fontainestreetscape.com 10 days in advance of the meeting and following the meeting.

The Public Hearing will begin with a brief project overview and presentation that will begin at 6:00PM, and will be followed by open questions for the project design team for approximately 15 minutes. This will be followed by a formal public comment period that will begin at approximately 6:30PM (limit of 3 minutes per speaker). Persons who are interested in attending are asked to register in advance by visiting https://www.chariottesville.gov/zoom.

Comments can be provided at the virtual hearing or submitted in writing, postmarked by May 21, 2021 to Mr. Kyle Kling, Transportation Project Manager, City of Charlottesville, City Hall, 610 E Market St, Charlottesville, VA 22902 or via e-mail to klinok@charlottesville.gov

The City of Charlottesville and VDOT ensures non-discrimination and equal employment in all programs and activities in accordance with Title VI and Title VII of the Civil Rights Act of 1964. No person shall be excluded from participation in or be denied the benefits of, or be subjected to discrimination under any program or activity receiving Federal financial assistance. If you feel you have been denied participation in, or denied benefits of, or been subjected to discrimination, in regard to this project or otherwise discriminated against because of your race, color, national origin, gender, age or disability, you may contact the Virginia Department of Transportation, Office of Equal Opportunity, 1401 E. Broad Street, Richmond, Virginia 23219 or phone (804) 786-2835 or TDD (800) 307-4639. TTY/TDD 711.

If you need more information or special assistance for persons with disabilities or limited English proficiency, contact. Neighborhood Development Services at (434) 970-3162 or TDD/TTY 711 at least one week in advance.

#### PUBLIC NOTICE

B4   WEDNESDAY, MAY 5, 2021							51	. •	1115		THE DAILY PROGRESS
CROPTS ON TV	20	CIVI-				x-Tampa Bay	52 35 14 3 73 172	131	Real Salt Lake 2 0 0 6 5 2	Menez.	Mayweather, with superb defensive skills
SPORTS ON TV	BA.	SKE	113	ALL		Nashville !	53 29 22 2 60 146 52 21 17 14 56 144	149	Austin 2 1 0 6 4 3 LA Galaxy 2 1 0 6 6 7	ST. LOUIS CARDINALS - Placed RHP Jordan Hicks on the 10-day IL retroactive to May 2.	and superior speed, wins a 12-round split
Schedule subject to change and/or		NI	BA				52 21 17 14 56 144 52 22 24 6 50 148		Los Angeles FC 1 0 2 5 4 2	Recalled RHP Johan Oviedo from Memphis	decision and the WBC 154-pound title in his first fight at that weight. The sellout crowd
blackouts	EASTE	ERN C	ONFE	RENCE		Detroit !	54 18 27 9 45 118	164	FC Dalfas 1 1 1 4 5 4 Houston 1 1 1 4 4 4	(Triple-A Southeast).	of 16,200 at the MGM Grand Garden in Las
Wednesday, May 5		w	L	Pct	GB	West	53 16 25 12 44 126 GP W LOT pts GF	GA	Sporting Kansas City 1 1 1 4 4 5 Portland 1 2 0 3 3 6	BASKETBALL	Vegas sets a record \$19 million gate. 2012 — I'll Have Another catches
COLLEGE LACROSSE (WOMEN'S)	x-Philadelphia x-Brooklyn	44	21 22	.677	1	x-Vegas x-Colorado	51 36 13 2 74 173 50 34 12 4 72 176	116	Colorado 0 2 1 1 1 4	National Basketball Association CLEVELAND CAVALIERS - Signed F	Bodemeister down the stretch and pulls
7 p.m.	Milwaukee	40	24	.625	31/2	x-Minnesota	51 33 14 4 70 168	140	Minnesota United 0 3 0 0 1 7 NOTE: Three points for victory, one point	Anderson Varejo to a 10-day contract.	away in the final furlong to win the Kentucky Derby. Jockey Mario Gutierrez, riding in his
PAC-12N - Pac-12 Tournament: Arizona St. vs. California, Quarterfinal, Palo Alto, Calif.	New York Atlanta	37 36	28 30	.569	7 8½	St. Louis Arizona	50 24 19 7 55 150 53 22 25 6 50 141	155	for tie.	ORLANDO MAGIC - Signed G Sindarius Thornwell to a two-way contract.	first Derby, guides the 3-year-old colt to a
DIVING	Miami	35	30	.538	9	Los Angeles !	50 20 24 6 46 133	149	Sunday, May 2 Miami O. Nashville O. tie	FOOTBALL	1½-length victory in front of a Derby-record crowd of 165 307
11 a.m.	Boston Charlotte	34	31	.523	10	San Jose Anaheim	52 20 26 6 46 142 53 16 30 7 39 117	181	Seattle 3, LA Galaxy 0	National Football League	2013 - LeBron James is the overwhelming
NBCSN — FINA: World Cup, Tokyo (taped)	Indiana	30	34	.469	131/2	North (	GP W LOT pts GF	GA	Vancouver 1, Colorado 0 Friday, May 7	BALTIMORE RAVENS - Signed T Alejandro	choice as the NBA's Most Valuable Player.
GOLF	Washington Toronto	30 27	35 38	.462	14 17	x-Toronto !	52 33 13 6 72 174	136	San Jose at Real Salt Lake, 9:30 p.m.	Villanueva to a two-year contract. CLEVELAND BROWNS — Signed DT Damion	The Miami star gets 120 of 121 first-place votes in this year's balloting, giving him the
11 p.m.	Chicago	26	39	.400	18		50 31 17 2 64 163 51 27 21 3 57 154	145	Saturday, May 8 Philadelphia at Chicago 1 n m	Square.	award for the fourth time.
GOLF - LPGA Tour: The Honda LPGA Thailand, First Round, Siam Country Club,	Cleveland Orlando	21 21	43	.328	221/2	Montreal !	51 24 18 9 57 148	147	Toronto FC at New York, 1 p.m.	DETROIT LIONS - Signed G Evan Heim and	2017 - Corey Perry scores 6:57 into the
Chonburi, Thailand	Detroit	19	46		25		50 22 25 3 47 132 52 20 27 5 45 143		D.C. United at Columbus, 1:30 p.m.	LS Scott Daly to contracts.  SAN FRANCISCO 49ERS - Waived DB	second overtime after the Anaheim Ducks rally from a three-goal deficit in the final
IIHF HOCKEY	WESTI					Vancouver	46 19 24 3 41 122	152	New England at Nashville, 1:30 p.m. Montreal at Vancouver, 3 p.m.	Adonis Alexander, WR Matt Cole and S Chris	minutes of regulation, completing a spectac-
5 p.m.		w	L	Pct	GB		its for a win, one poin The top four teams in		Houston at FC Dallas, 3:30 p.m.	Edwards. TENNESSEE TITANS – Agreed to terms with	ular 4-3 comeback win over the Edmonton Oilers. Rickard Rakell scores the tying goal
NHLN - U-18 World Championship: Canada	x-Utah x-Phoenix	47	18	.723	-	division will qua	alify for playoffs under		New York City FC at Orlando City, 6 p.m. Los Angeles FC at LA Galaxy, 8 p.m.	WR Fred Brown on a multi-year contract.	with 15 seconds left in regulation to cap a
vs. Sweden, Semifinal, Frisco, Texas	x-Phoenix x-Denver	46 43	18 22	.719	4	season's tempor x-clinched playo	rary realignment.		Minnesota at Colorado, 10 p.m.	HOCKEY	stunning sequence of three goals in just over three minutes, all with goalie John Gibson
	x-L.A. Clippers	43	22	.662	4	y-clinched division	ion		Sunday, May 9 Atlanta at Miami 1 n m	National Hockey League	three minutes, all with goalle John Gibson pulled for an extra attacker.
12:30 p.m. MLBN — Chicago White Sox at Cincinnati	L.A. Lakers Dallas	37	28 28	.569 563	10%	Boston 3, New Je	nday's results		Seattle at Portland, 3 p.m.	COLORADO AVALANCHE – Reassigned G Hunter Miska to the taxi squad.	2018 - Justify splashes through the slop
3 p.m.	Portland	36	29	.554	11	Buffalo 4, N.Y. Is	landers 2		Austin at Sporting Kansas City, 7:30 p.m.	OTTAWA SENATORS - Reassigned G Kevin	to win the Kentucky Derby by 2½ lengths, becoming the first colt in 136 years to wear
MLBN - San Francisco at Colorado OR Baltimore at Seattle (games joined in	Golden State Memohis	33	32	.508	14	Carolina 5, Chica Nashville 4, Colu	igo 2		UEFA Champions League	Mandolese to Belleville (AHL).  MONTREAL CANADIENS — Recalled C Alex	the roses after not racing as a 2-year-old.
progress)	San Antonio	31	33	.484	151/2	Montreal 3, Toro	onto 2, OT		SEMIFINALS First leg	Belzile from Laval (AHL) to the taxi squad.	The colt that began his racing career in February improves to 4-0 and gives trainer
7:30 p.m. ESPN – LA Dodgers at Chicago Cubs	New Orleans Sacramento	29 27	36 37	.446	18	Florida 5, Dallas St. Louis 3, Anah	4, OT		Tuesday, April 27 Real Madrid (Spain) 1, Chelsea (England) 1	SAN JOSE SHARKS – Reassigned D Jacob Middleton and C Tristen Robins to San Jose	Bob Baffert his fifth Derby victory, Jockey
10:30 p.m.	Oklahoma City	21	44	.323	26	Minnesota 6, Ver	gas 5		Wednesday, April 28	(AHL).	Mike Smith earns his second Derby victory
MLBN - Tampa Bay at LA Angels OR	Minnesota Houston	20 16	45 49	.308	27	Edmonton 5, Van			Paris-Saint-Germain (France) 1, Manchester City (England) 2	East Coast Hockey League TIII SA OII FRS – Released G Rob Mattison	as the 5-2 favorite in the field of 20.
Toronto at Oakland (games joined in progress)	x-clinched play	off spo	t.		31	Los Angeles 3, A Colorado 5, San			Second leg	TULSA DILERS – Released G Rob Mattison from EBUG, Acquired G Hayden Stewart and	ODDS
NRA	Orlando 119, De	onday'	's resu	lts		Ottawa 2, Winnip Washington 6, N			Tuesday, May 4 Manchester City (England) 2, Paris-Saint-	F Robby Jackson. Released F Tyler Kobryn	
9 p.m.	Washington 154	4. India	ana 14	1		Philadelphia 7, P			Germain (France) O, Manchester City	and D Austin McEneny from standard player contracts.	Fanduel.com Home team in CAPS.
NBATV - San Antonio at Utah	Golden State 12 Atlanta 123, Po	23, Nev	w Orle	ans 108		Tue	esday's results		advanced on 4-1 aggregate. Wednesday, May 5	COLLEGE	MLB
NHL HOCKEY	Philadelphia 10			14		Boston at New Jo Chicago at Carol			Chelsea (England) vs. Real Madrid (Spain),	ST. NORBERT - Named Cam Fuller director	WEDNESDAY
7 p.m.	New York 118, I					N.Y. Islanders at	Buffalo, (n)		3 p.m.  CHAMPIONSHIP	of athletics and physical education.	National League
NBCSN — Washington at NY Rangers 9:30 p.m.	Utah 110, San A L.A. Lakers 93,					Pittsburgh at Ph Edmonton at Var	ncouver, (n)		Saturday, May 29	ON THIS DATE	at COLO114 San Fran103
NBCSN - Colorado at San Jose	Tu	resday	's resu	ilts		Weds	nesday's games		At Istanbul Manchester City (England) vs. Chelsea	ON THIS DATE	at MIAMI -147 Arizona +133 Atlanta -127 at WASH. +112
RUGBY	Charlotte at De Phoenix at Clev					Dallas at Tampa Montreal at Otta	awa. 7 p.m.		(England)-Real Madrid (Spain) winner,	May 5	Milwaukee -135 at PHIL +125
5:30 a.m. (Thursday)	Brooklyn at Mil		e, (n)			Nashville at Colu	ımbus, 7 p.m.		3 p.m.	1904 - Cy Young of the Red Sox pitches a perfect game against the Philadelphia	L.A. Dodgers -172 at CHICAGO +157 at ST. LOUIS -110 N.Y. Mets -104
FS2 - NRL: Melbourne at South Sydney	Dallas at Miam Golden State at	t New I	Orlean	is. (n)		Anaheim at St. L	LY. Rangers, 7 p.m. Louis, 8 p.m.		TRANSACTIONS	Athletics, beating Rube Waddell 3-0.	at SAN DIEGO -245 Pitt. +215
SOCCER (MEN'S)	Sacramento at	Oklah	oma Ci	ity, (n)		Vegas at Minnes	iota, 8 p.m.			1934 – Cavalcade wins the Kentucky Derby	American League Balt111 at SEATTLE +101
2:40 p.m. CBSSN – UEFA Champions League: Real	Toronto at L.A.	Clippe	ers, (n) av's ga	mes		Colorado at San Winnipeg at Cals			BASEBALL Major League Baseball	by more than three lengths over Discovery. It's his third victory in less than two weeks.	at N.Y. YANKEES -130 Houston +120 at MINN. OFF Texas OFF
Madrid at Chelsea, Semifinal Leg 2	Boston at Orlan	ndo, 7	p.m.			Los Angeles at A	Arizona, 10 p.m.		American League	1966 - The Montreal Canadiens beat the	at BOSTON -180 Detroit +165
8 p.m. FS2 - CONCACAF Champions League:	Portland at Cle Memphis at Mir	veland nnesot	1, 7:30 ta. 8 p.	p.m. .m.		Buffalo at Pittsb	irsday's games iureh. 7 p.m.		CHICAGO WHITE SOX — Placed OF Luis Robert on the 10-day II. Recalled INF Danny	Detroit Red Wings 3-2 to win the Stanley Cup in six games.	clev160 at KAN. CITY +150 at OAKLAND -115 Toronto +105
Columbus Crew at CF Monterrey,	Philadelphia at	Houst	ton, 8			Chicago at Carol	lina, 7 p.m.		Mendick from Charlotte (Triple-A Southeast).	1969 - The Boston Celtics beat the Los	Interleague
Quarterfinal Leg 2 10 n.m.	Phoenix at Atla Sacramento at			m		Montreal at Toro			DETROIT TIGERS – Reassigned RF Nomar Mazara to Toledo (Triple-A Midwest)	Angeles Lakers 107-102 in the seventh	at CINCL -121 Chi.WS +110 at I.A. ANGELS OFF Tampa OFF
FS1 - CONCACAF Champions League:	Washington at	Milwai	ukee, 8				Y. Islanders, 7 p.m.		Mazara to Toledo (Triple-A Midwest). KANSAS CITY ROYALS — Signed SS Alcides	game to win the NBA championship for the 10th time in 11 years. Player-coach Bill	NBA
Portland at Club América, Quarterfinal Leg 2	New York at De San Antonio at					Vancouver at Ed	monton, 9 p.m.		Escobar to a minor league contract.	Russell and Sam Jones retire as players.	WEDNESDAY
SOCCER (WOMEN'S)	Th	ursday	y's gan	nes		S	OCCER		National League ATLANTA BRAVES - Recalled SS Sean	1973 - Secretariat, ridden by Ron Turcotte, wins the Kentucky Derby with a record time	FAV. LINE O/U U-DOG Boston 5½ (217½) at ORLANDO
12:30 p.m. NBCSN - FASL: Chelsea at Tottenham	Chicago at Cha Brooklyn at Dai	rlotte,	7 p.m.					_	Kazmar Jr. from alternate training site.	of 1:59.2. Secretariat beats Sham by 21/2	Portland 101/2 (2231/2) at CLEVELAND
Hotspur	Washington at	Toront	0.7:30	p.m.			MLS		CHICAGO CUBS - Placed INF Nico Hoerner on the 10-day IL. Placed RHPs Jake Arrieta	lengths and goes on to win the Triple Crown.	at MILWAUKEE 8½ (239½) Wash. Phil 11½ (225½) at HOUSTON
SURFING	Atlanta at India Memphis at De	ana, 8	p.m. R n m			Easte	ern Conference W L T Pts GF	GA	and Dan Winkler on the 10-day IL retro-	1978 - Pete Rose of the Reds becomes the 14th player with 3,000 hits, singling in the	at INDIANA 41/2 (2381/2) Sacramento
10 p.m.	L.A. Lakers at I	L.A. Cli	ppers,			New England	2 0 1 7 5	3	active to May 3. Recalled LHP Kyle Ryan and RHP Keegan Thompson from Iowa	fifth inning against Montreal's Steve Rogers at Cincinnati's Riverfront Stadium	Memphis 3½ (236½) at MINN. Phoenix 2½ (225½) at ATLANTA
FS2 - WSL Championship Tour: The	Oklahoma City	at Goli	den St	ate, 10 p	.m.	New York City FC Orlando City	2 1 0 6 8	2	(Triple-A Midwest). Selected the contract	at Cincinnati's Riverfront Stadium. 1993 - Canisius beats Niagara 11-1 in	at DENVER 3½ (214½) New York
Namaqualand Pro, Northern Cape, South Africa		Tata	KΕ	v		Montreal	10256	4	of INF Ildemaro Vargas from Iowa (Triple-A Mirhwest)	softball to set an NCAA Division I record	at UTAH 7½ (222½) San Antonio NHL
TENNIS	_					Atlanta Inter Miami CF	1 1 1 4 4		COLORADO ROCKIES - Recalled RHP Ryan	with 34 straight wins.	WEDNESDAY
5 a.m.	East	NI	HL	T pts		New York D.C. United	1 1 1 4 4 1 2 0 3 5 1 2 0 3 3	5	Castellani from Albuquerque (Triple-A East). LOS ANGELES DODGERS – Recalled C	2001 - Monarchos wins the Kentucky Derby carrying Jorge Chavez across the finish line	FAV. LINE U-DOG LINE
TENNIS - Madrid-ATP/WTA, WTA	x-Washington	52 33	3 14	5 71 1	31 155	Nashville	0 0 3 3 4	- 4	Keibert Ruiz.	in 1:59 4-5, only two-fifths of a second off	Nashville -172 at COLUMBUS +147 Wash121 at NY RANGERS +102
Quarterfinals, ATP Early Rounds 6.a.m.	x-Pittsburgh	53 34	4 16	3 71 1	30 149	Columbus Toronto FC	0 0 2 2 0 0 1 1 1 4	6	MIAMI MARLINS - Purchased the contract	the track record set by Secretariat en route to the Triple Crown in 1973. Monarchos	at TAMPA BAY -161 Dallas +137
TENNIS - Madrid-ATP/WTA, WTA	x-Boston x-N.Y. Islanders			6 68 1		Philadelphia	0 2 1 1 1	- 4	of LHP Rob Zastryzny from Long Island (Atlantic League).	finishes a dominating 4¾ lengths over	Montreal -165 at OTTAWA +140 Vegas -124 at MINN. +103
Quarterfinals, ATP Early Rounds 5 a.m. (Thursday)	N.Y. Rangers	53 26	6 21	6 58 1	70 145	Chicago Cincinnati	0 2 1 1 3 0 2 1 1 2	7 10	MILWAUKEE BREWERS - Signed 2B Logan	Invisible Ink. 2007 – Street Sense, ridden by Calvin Borel,	at ST. LOUIS -248 Anaheim +206
5 a.m. (Thursday) TENNIS — Madrid-ATP/WTA, WTA				7 53 1			ern Conference		Forsythe, C Christian Kelley and LHP Wade LeBlanc to minor league contracts.	roars from next-to-last in a 20-horse field	Colo275 at SAN JOSE +226 at CALGARY -121 Winn, +102
Semifinals, ATP Early Rounds	Buffalo	53 14	4 32	7 35 1	30 187		W L T Pts GF	GA	SAN FRANCISCO GIANTS - Placed INF	to win the Kentucky Derby by 2 1-2 lengths	at ARIZONA -135 L.A. +112
6 a.m. (Thursday) TENNIS - Madrid-ATP/WTA, WTA	Central x-Carolina	GP V	V L C	7 77 1	SF GA	Seattle Vancouver	2 0 1 7 8 2 0 1 7 4	1 2	Tommy La Stella on the 10-day IL retroactive to May 3. Recalled INF Jason Vosler from	over Hard Spun. 2007 - Floyd Mayweather Jr. beats Oscar	For the latest odds, go to FanDuel Sportsbook, https://sportsbook.fanduel.
Semifinals, ATP Early Rounds	x-Carolina x-Florida	54 35	5 14	5 75 1	30 152	San Jose	210 6 8	4	alternate training site. Recalled LHP Conner	De La Hoya in one of the richest fights.	com/
								_			

Lynch
From B1

- ranked as the 24th-obest prospect on MLB.com — branched as the 24th obest prospect on MLB.com — branched as the 24th obest prospect on MLB.com — branched as the 24th obest prospect on MLB.com — branched as the 24th obest prospect on MLB.com — branched as the 24th obest prospect on MLB.com — branched that moving forward command issues, walking command issues, walking of the 24th obest obes of the 24th obest of the 24th obest obes of the 24th o







#### **DESIGN PUBLIC HEARING**

Fontaine Avenue Streetscape
State Project: U000-104-296 (UPC 109484); Federal Project: NHPP-5104(255)

#### PUBLIC NOTICE



\$\$\$ financing available this month only

No Payments for 18 MONTHS

Call today for your **FREE** in-home or virtual quote!





ASSOCIATED PRESS

Xander Schauffele watches as his ball goes in for an eagle on the 15th hole during the third

#### Golfer is in what has become very familiar territory

THE ASSOCIATED PRESS
AUGUSTA, Ga. — Xander Schauffele is in what has become familiar territory. He's close to the top of the leaderboard in a major championship.

championship.

He's hoping Sunday isn't more of the same when it

owner of the same when it comes to finishes. Schauffele is in a cluster for our players at 7 under through three rounds of the Masters, leaving failin forus shots back of Hideki Matsuyama going into the final round. He's had five top-five finishes in majors, including at tei for second — one shot behind without rounder of a major break. He salvaged part to reaking that the same that the salvaged part to reak augusta National in 2019. And now comes another chance for a major break. The salvaged part to restaugusta National in 2019. The salvaged part to result the salvaged part to resu

And now comes another chance for a major break-through.

"I think I'm playing really good golf," Schauffele said.
He and Matsuyama were the late for second said. "I was excited for to-day after yesterday, some of the iron shots I was able to hit. I'm excited for tomorrows well."

He's had chances before. Schauffele briefly was atop the leaderboard on the back nine at Augusta National in 2019, but failed to make bride on the par-515th.

That putt temporarily pulled him even with Matstomake bride on the par-515th.

That putt temporarily pulled him even with Matstomake bride on the par-515th.

That putt temporarily pulled him even with Matstomake bride on the par-515th and wound up losing to Woods by one. He didn't even seem disappointed then, almost thrilled to be part of witnessing history.

And in 2018, he was tied for semantic for season of the late for woods by make my done and the semantic properties and the s

the lead going into the final round of the British Open Hideki was going to make — losing there by two shots to Francesco Molinari. his, I was just trying to stay in touch?"

This in the color was not so that the color of the week and also the things I did well in those moments. Looking forward to tomorrow."

Schauffele is a cluster of four players at 7 under, to fight to say close.

#### Masters

the delay, a tee shot into the trees on the right. He punched a 7-iron out to 20 feet for birdie and was on

a crucial par putt. He was in tears after that round, in 5-iron to a left pin to enjoyed this week."

a player under enormous pressure ingolf-mad japan. Matsuyama wasn't the first Japanese star of his generation — that was generation — that was birdie, and then his pitch — Amateur last Saturday.





he City of Charlottesville and VDOT ensures non-discrimination and equal employment in all progra accordance with Title VI and Title VII of the Civil Rights Act of 1964. No person shall be excluded to

#### **PUBLIC NOTICE**



# City of Charlottesville Fontaine Avenue Streetscape Improvements



### **APPENDIX B:**

**Public Design Hearing Attendance Log** 

Attended User Name (Original Name) Email

Yes Lachen Parks (city staff) (Joe Rice) ricej@charlottesville.gov

**Panelist Details** 

Attended User Name (Original Name) Email

Yes Michael Barnes michaeld.barnes@vdot.virginia.gov
Yes Michael Barnes michaeld.barnes@vdot.virginia.gov
Yes Tony Edwards Edwardst@charlottesville.gov

Yes Amy Samberg asamberg@rkk.com
Yes Kyle Kling klingk@charlottesville.gov

Yes Owen Peery opeery@rkk.com
Yes Ken Ray kray@tooledesign.com

Attendee Details

Attended User Name (Original Name) First Name Last Name

Yes Paul's Rental Properties LLC Paul's Rental Properties LLC

Yes John Stuart John Stuart Yes John Stuart John Stuart Keith Keith Lancaster No Jake Jake Minturn No Yes Peter Ohlms Peter Ohlms Yes Peter Ohlms Peter Ohlms Peter Ohlms Peter Ohlms Yes

No Blair Blair St Ledger-Olson

NohelenhelenwilsonNoCarolCarolStephensNoYasmineYasmineWashington

Tim Popa Tim Popa Yes Yes Robyn Kells Robyn Kells Yes lorie craddock lorie craddock Yes Ginny Bixby Ginny Bixby No Ethan Ethan Gruber No Glenda Glenda Davis Yes margaret cooper margaret cooper No lachenparksl lachen parksl **Chris Simmons** Chris Simmons Yes Yes Jolee Horn Jolee Horn Yes Bill Goldeen Bill Goldeen Julia Julia Bartus-Dobson No

Yes d smith smith d Yes Ryan Casey Casev Ryan Ryan Yes Ryan Casey Casey No Martin Martin Quarles Tom Bninski Tom Bninski Yes Yes Tom Bninski Tom Bninski Yes Tom Bninski Tom Bninski Yes Tom Bninski Tom Bninski Yes John Ornelas John Ornelas Yes kate bailey kate bailey Yes kate bailey kate bailey Yes Roger Cobb Roger Cobb Yes Jeff Greer Jeff Greer No Peter Peter Krebs

Yes	Tom FitzPatrick	Tom	FitzPatrick
Yes	Scott Clark	Scott	Clark
Yes	Mimi and Kevin Fitzpatrick	Mimi and Kevin	Fitzpatrick
Yes	Ashley Tarter	Ashley	Tarter
Yes	Holly	Holly	
Yes	Adrienne Dent	Adrienne	Dent
Yes	Ireneusz Gorniak	Ireneusz	Gorniak
No	Joseph	Joseph	Herbert
Yes	Liz Russell	Liz	Russell
No	Thomas	Thomas	Boyd
No	Paul	Paul	Josey
No	Margaret	Margaret	Gilliland
Yes	Christopher Hawk	Christopher	Hawk
Yes	Andrea Hawkes	Andrea	Hawkes
Yes	Brian Copeland	Brian	Copeland
Yes	Brian Copeland	Brian	Copeland
Yes	Brian Copeland	Brian	Copeland
Yes	Brian Copeland	Brian	Copeland
Yes	Jess Wenger	Jess	Wenger
Yes	Amy Anderson	Amy	Anderson
Yes	Stuart Gardner	Stuart	Gardner
Yes	Stuart Gardner	Stuart	Gardner
No	molly	molly	conger
Yes	Patrick Wright	Patrick	Wright
Yes	David Brown	David	Brown
No	Donna	Donna	Gray
No	Rex	Rex	Linville
No	Meredith	Meredith	Hoos
Yes	Alexander Ikefuna	Alexander	Ikefuna
Yes	Jeanette Janiczek	Jeanette	Janiczek

# City of Charlottesville Fontaine Avenue Streetscape Improvements



### APPENDIX C: Public Design Hearing Brochure



Date: Wednesday, May 12, 2021 Time: 6:00 PM – 7:30 PM

Location: Held Virtually via Zoom



## FONTAINE AVENUE STREETSCAPE IMPROVEMENTS PROJECT

www.fontainestreetscape.com

VDOT Project Number: U000-104-296, P101, R201, C501

**UPC 109484** 

#### PROJECT GOALS

Improved pedestrian and bicycle facilities
Enhanced safety for all users
Improved transit access
Improved traffic flow

#### Welcome to the City of Charlottesville Design Public Hearing

#### **DESIGN PUBLIC HEARING**

**Welcome to the Fontaine Avenue Streetscape Design Public Hearing.** This meeting provides an opportunity for any person, acting on his or her behalf or representing a group or government agency, to review the displayed project exhibits and give the City of Charlottesville comments and/or suggestions on this project. Verbal comments will be accepted during tonight's hearing. Written statements may be submitted via comment forms, on the project website or in writing to the City (address on the last sheet) on or before May 26, 2021.

All comments will be reviewed by the City of Charlottesville and the project design team. Questions and concerns raised as a result of this public meeting will be considered by the City of Charlottesville before the project is approved for right-of-way acquisition and construction. A transcript of all comments will be available to the public after the public hearing comment period closes. Your input is encouraged and appreciated.

#### PROJECT OVERVIEW

Fontaine Avenue serves as a mixed use residential/commercial Gateway corridor into the City of Charlottesville, the University of Virginia, and the UVA Hospital. This Project includes a comprehensive revitalization and a corridor improvement program for Fontaine Avenue from the City Limit to the intersection of Fontaine Avenue with Maury Avenue and Jefferson Park Avenue. The corridor has been selected to receive funding for improvements described herein through the VDOT Smartscale process. Key components in the scope of work for the project include:

- Enhanced gateway corridor into the City of Charlottesville
- Improved pedestrian access, including wider sidewalks and improved crosswalks at key intersections
- Improved bicycle facilities with the addition of bicycle lanes
- Incorporation of landscaping and street trees and implementation of green infrastructure for stormwater treatment
- Improved access to existing transit facilities
- Installation of energy efficient pedestrian lighting





Date: Wednesday, May 12, 2021 Time: 6:00 PM – 7:30 PM

Location: Held Virtually via Zoom

#### PROJECT BACKGROUND

City Staff established the scope and design parameters of this project as part of the Smartscale application that was submitted to VDOT and was awarded the funding based on the scope and potential value that this project has for the corridor and the community. The scope and elements of the project were established by staff utilizing a variety of initiatives within the City of Charlottesville that are focused on enhancing the vibrancy and quality of life, including the City of Charlottesville Comprehensive Plan, the Bicycle and Pedestrian Master Plan, and Streets That Work. With a firm grasp of background information, the project team has begun the design concept and the public involvement process to ensure agreement with the project's purpose and need during development of a conceptual design for the corridor.

#### **COMMUNITY OUTREACH**

To help guide the project, the City appointed a project Steering Committee. The process also involves coordination with the following City Council appointed stakeholder groups:

- PLACE Design Task Force
- Planning Commission

The City of Charlottesville and project design team have provided multiple opportunities for the public to provide input into the plan development process. These include:

- A project website
- Two Public Workshops
- Five Steering Committee Meetings
- Two meetings with the PLACE Design Task Force
- Planning Commission Work Session
- Planning Commission Meeting
- City Council Meeting

Feedback from each of these sessions has been incorporated into the design as it continues to evolve. The feedback received from this meeting will also be used to update the documents prior to right-of-way acquisition and construction.

#### RIGHT OF WAY

Improvements will require the acquisition of land for right-of-way and easements. The right-of-way and easements, depicted on the meeting displays, are preliminary. As the City of Charlottesville further develops the design of the project, additional easements or right-of-way may be required beyond the proposed limits shown on the preliminary plans. Impacted property owners will be informed of the exact location of right-of-way and easements during the formal right-of-way acquisition process. Information about right-of-way acquisitions is provided in VDOT's brochure entitled Right-of-Way and Utilities: A Guide for Property Owners and Tenants, which is available at the right-of-way table at the public hearing or online at https://www.virginiadot.org/business/resources/Right\_of\_way/A\_Guide\_for\_Property\_Owners\_ and\_Tenants.pdf. After this meeting, information regarding right-of-way acquisition may be obtained from the City of Charlottesville Neighborhood and Development Services, located at City Hall, 610 E Market St. Charlottesville, VA 22902.

#### **CIVIL RIGHTS**

It is the responsibility of the City of Charlottesville to ensure that all members of the community are afforded an opportunity to participate in public decisions about transportation systems and project affecting them, which is why your input is greatly encouraged.

The City of Charlottesville and VDOT ensures non-discrimination and equal employment in all programs and activities in accordance with Title VI and Title VII of the Civil Rights Act of 1964. No person shall be excluded from participation in or be denied the benefits of, or be subjected to, discrimination under any program or activity receiving federal financial assistance. If you feel you have been denied participation in, or denied benefits of, or been subjected to discrimination, in regard to this project or otherwise discriminated against because of your race, color, national origin, gender, age, or disability, you may contact the Virginia Department of Transportation, Office of Equal Opportunity, 1401 E. Broad Street, Richmond, Virginia 23219 or phone (804) 786-2835 or TDD (800) 307-4630, TTY/TDD 711.



Date: Wednesday, May 12, 2021 Time: 6:00 PM – 7:30 PM

Location: Held Virtually via Zoom

#### **ENVIRONMENTAL REVIEW**

The City of Charlottesville has prepared environmental reviews and performed coordination efforts to obtain information about environmental resources within the project vicinity. Natural and historic resource agencies have been provided with an opportunity to review and comment on the project during its development. Opportunities for avoidance, minimization, and mitigation of environmental impacts have been identified. The National Environmental Policy Act (NEPA) is applicable to this project and a NEPA document (Programmatic Categorical Exclusion) has been prepared in cooperation with the Federal Highway Administration (FHWA) and in accordance with federal guidelines.

The NEPA document includes information from various technical reviews including those related to natural resources, water quality, water resources, threatened and endangered species, and other quantifable impacts. In compliance with the National Historic Preservation Act, Section 106 and 36 CFR Part 800, information concerning the potential effects of the proposed project on properties listed in or eligible for listing in the National Register of Historic Places also has been evaluated.

The draft environmental document is available for review at this meeting and on the project website. At this time, the project has received a ruling of no adverse effect from the Virginia Department of Historic Resources (VDHR) due to little or no impact on historic resources.

#### **ESTIMATE PROJECT COST**

PE (Survey, Environmental, Design)	\$1.2M
RW (Right of Way and Easement Acquisition, Utility Relocation	\$3.7M
CN (Construction, Oversight, Inspection, Contingencies)	\$6.8M
TOTAL PROPOSED PROJECT FUNDING	\$11.7M



Project is fully funded through SmartScale

#### **FEDERAL AID**

This is a federal aid project; FHWA must approve the need for the proposed highway improvements as well as the environmental documents, plans, specifications, cost estimates, right-of-way acquisitions, and construction procedures. This process provides additional assurance that federal, state, and local goals and objectives are met and that opportunity for public participation is provided. Federal and state regulations require that a wide range of factors and impacts are considered and that the final decisions are made in the best overall public interest.





Date: Wednesday, May 12, 2021 Time: 6:00 PM – 7:30 PM

Location: Held Virtually via Zoom

#### FONTAINE AVENUE STREETSCAPE IMPROVEMENTS PROJECT

www.fontainestreetscape.com

VDOT Project Number: U000-104-296, P101, R201, C501 UPC 109484

#### **PROJECT SCHEDULE**

#### **PROJECT CROSS SECTIONS**

Fall 2018 – Spring 2019

#### CONCEPTUAL DEVELOPMENT

- Data Collection
- •Traffic Analysis
- Alternative Concepts

Spring 2019 -Winter 2019

#### PRELIMINARY DESIGN

- •Refine Concepts
- Prepare 30% Plans
- Agency Review

Winter 2019 – Summer 2020

#### DESIGN DEVELOPMENT

- •Prepare 60% Plans
- Incorporate Feedback

Summer 2021 – Winter 2023

#### RIGHT OF WAY AND UTILITIES

- Request Right of Way Authorization
- •Utility Relocations
- Easements

Summer 2021 – Winter 2023

#### FINAL DESIGN

- •Prepare 100% Plans
- Coordinate Bid Package
- Final Agency Review
- •Request Authorization for Construction

Fall 2022 – Spring 2023

#### ADVERTISEMENT AND BIDDING

- Advertise for Contractor
- Complete Bidding Process
- Prepare Contract
- Award Contract

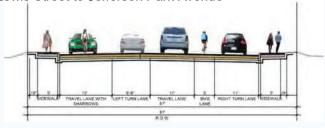
Spring 2023

#### **CONSTRUCTION PHASE**





Lewis Street to Jefferson Park Avenue



#### **CONTACT INFORMATION**

For more information contact:

Kyle Kling, City of Charlottesville Transportation Project Manager

Telephone: 434.970.3394

Email: klingk@charlottesville.gov

PROJECT WEBSITE: www.fontainestreetscape.com

# City of Charlottesville Fontaine Avenue Streetscape Improvements



### **APPENDIX D:**

**Virtual Public Meeting Presentation** 

https://fontainestreetscape.com/design-publichearing/





## Fontaine Avenue Streetscape Improvements

Design Public Hearing May 12, 2021







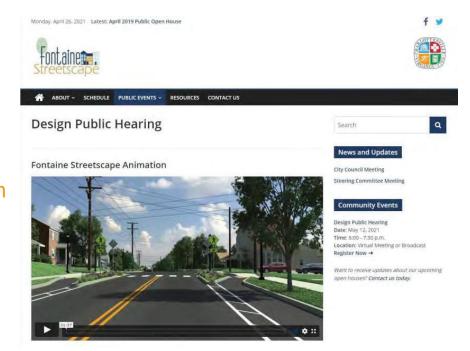




### Agenda



- Project Update
  - Review
  - Renderings
- Next Steps
- For More Information
  - www.fontainestreetscape.com









## Project Update

Review



### **Project Goals**



- Make a Complete Street
  - Improve Pedestrian, Bicycle, and Transit accommodations
- Increase Safety and Comfort for Pedestrians and Bicyclists
  - Provide a buffer between roadway and bicycle/pedestrian facilities
  - Where feasible, provide physical separation between bicycle/pedestrian facilities
- Beautify the Corridor as a Gateway
  - Provide landscaping and hardscaping materials that provide shade, comfort, safety, and increase the attractiveness of the gateway
- Improve Access and Connections to Local Facilities for All Users
  - Bicyclists
  - Pedestrians
  - Transit
  - UVA Health System Shuttle

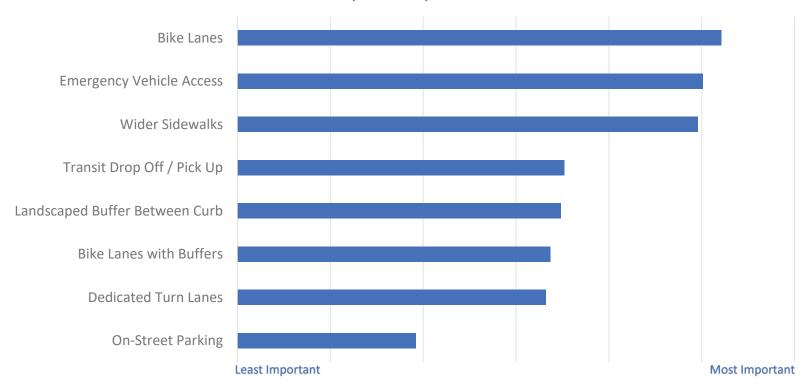


### 4/18/19 Public Open House #2 - Feedback





#### **Compiled Importance**





### **Project Budget**





PE (Survey, Environmental, Design) = \$1,200,000

RW (Right of Way and Easement

Acquisition, Utility Relocation = \$3,700,000

CN (Construction, Oversight,

Inspection, Contingencies) = \$6,800,000

■ TOTAL PROPOSED PROJECT FUNDING = \$11,700,000

Project Is Fully Funded Through SmartScale (HB2)





### Initial Project Schedule





Fall 2018 Spring 2019

#### **CONCEPTUAL DEVELOPMENT**

- Data Collection
- Traffic Analysis
- Alternative Concepts

Spring 2019 Winter 2019

#### PRELIMINARY DESIGN

- •Refine Concepts
- Prepare 30% Plans
- Agency Review

Winter 2019 Summer 2020

#### **DESIGN DEVELOPMENT**

- Prepare 60% Plans
- •Incorporate Feedback

Summer 2021 Winter 2023

#### RIGHT OF WAY AND UTILITIES

- •Request Right of Way Authorization
- Utility Relocations
- Easements

#### Summer 2021 Winter 2023

#### FINAL DESIGN

- •Prepare 100% Plans
- Coordinate Bid Package
- Final Agency Review
- •Request Authorization for Construction

Fall 2022 Spring 2023

#### ADVERTISEMENT AND BIDDING

- Advertise for Contractor
- Complete Bidding Process
- Prepare Contract
- Award Contract

Spring 2023

#### **CONSTRUCTION PHASE**



### **Meeting Updates**



- 11/15/18 Steering Committee Meeting #1
- 01/31/19 Public Information Meeting #1
- 02/25/19 Technical Committee Meeting #1
- 02/28/19 Steering Committee Meeting #2
- 03/14/19 PLACE Task Force Meeting #1
- 03/25/19 Steering Committee Meeting #3
- 04/18/19 Public Open House #2
- 06/21/19 Technical Committee Meeting #2
- 07/11/19 PLACE Task Force Meeting #2
- 07/23/19 Planning Commission Work Session
- 09/17/19 Steering Committee #4
- 12/10/19 Planning Commission Approval of Comprehensive Plan Compliance
- 01/06/20 City Council Accepted Planning Commission's Recommendation
- 06/25/20 Technical Committee Meeting #3
- 09/14/20 Utility Field Inspection (UFI) Meeting
- 10/20/20 Steering Committee Meeting #5
- 05/12/21 Design Public Hearing








## Project Update

Renderings



### **Project Area**







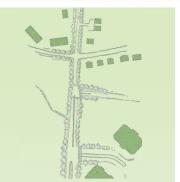




### **Design Concept Overview**







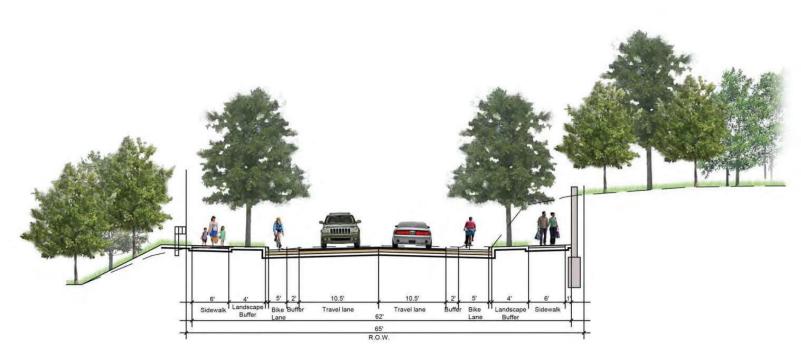




## Project Update – Graphic Rendering







City Limits to Summit Street





## Project Update – Graphic Rendering







Summit Street to Lewis Street

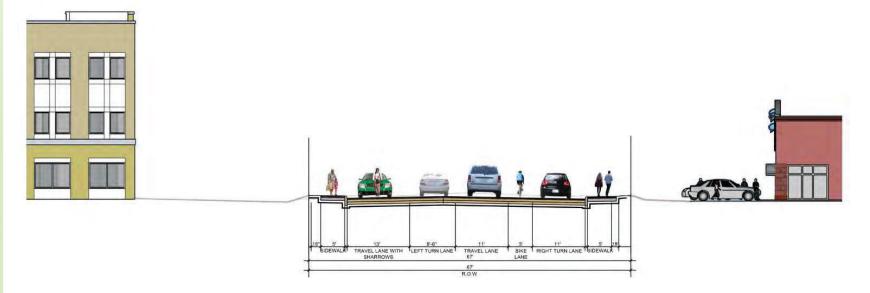




## Project Update – Graphic Rendering







Lewis Street to Jefferson Park Avenue



## Project Update – Video Rendering









### **Next Steps**



- Summer 2021 City Council approval of the Design Public Hearing findings
- Late Summer 2021 Obtain authorization from VDOT on right-of-way
- Early in 2022 Begin right-of-way phase
- Early in 2022 Submit 90% Drawings





### For More Information



- For more information visit the Project Website:
  - www.fontainestreetscape.com
- Plans can be found on the Project Website
  - If you need more information or special assistance seeing the plans, please contact the City Project Manager, Kyle Kling, to set up an appointment at City Hall
    - ► <u>klingk@charlottesville.gov</u>
    - **▶** (434)970-3394









## Thank you!

- Please provide your comments on the project in one of the following ways:
  - Take our survey by May 26, 2021: www.fontainestreetscape.com
    - Send comments to Kyle Kling

Email: klingk@charlottesville.gov
Mail to: City of Charlottesville
Neighborhood Development Services
Attn: Kyle Kling
PO Box 911
Charlottesville, VA 22902









# City of Charlottesville Fontaine Avenue Streetscape Improvements



# **APPENDIX E:**Survey Questionnaire

### FONTAINE AVENUE STREETSCAPE IMPROVEMENTS PROJECT

## DESIGN PUBLIC HEARING COMMENT FORM

Comments Due by May 26, 2021

The design team encourages you to share your ideas for improving Fontaine Avenue. Please complete and return this form by mailing it to the address on the back or completing the form online. The input you provide will be used to help finalize the project. Thank you for your participation.

For your convenience, you may complete this comment form online at: www.fontainestreetscape.com

NAME	EMAIL:	
ORGANIZATION/AFFILIATION:		
ADDRESS:	CITY/STATE:	ZIP:
Check those that best describe y Renter/Tenant in The Study Area  Employee of UVA  Student at UVA  Has the project adequately addr  Safety  Traffic Congestion  Pedestrian Access  Bicycle Access  Additional Comments:	Own Rental Property in The Study Area  Own Primary Residence in The Study Area  Commuter Through the Study Area  essed the following items?  Yes  Yes  No  Yes  No  Yes  No  No  Yes  No  No  No	Business Owner in The Study Area  Employed Within the Study Area  Other
Please provide any additional inf he final design of this project?	Formation which you believe will assist the C	ity of Charlottesville in developing
Did this meeting help you unde	rstand the project better? What other infor	mation would you like to see, if any

Please respond to this form via our website, <u>www.fontainestreetscape.com</u> or fold and mail to the address below. All written comments on this study **must be received by May 26, 2021** to be included as part of the public record.

Postal Service will not deliver without a stamp

City of Charlottesville
Neighborhood Development Services
Attn: Kyle Kling
PO Box 911
Charlottesville, VA 22902

### Questions or Comments on the Project?

- Complete this comment form in writing and mail to the above address or visit the project website
  at, <u>www.fontainestreetscape.com</u>, and fill out this comment sheet online
- E-mail questions to the design team through the project website, or write to the City of Charlottesville Project Manager:

Mr. Kyle Kling
City of Charlottesville, Neighborhood Development Services
PO Box 911
Charlottesville, VA 22902
434.970.3394
klingk@charlottesville.gov

# City of Charlottesville Fontaine Avenue Streetscape Improvements



### **APPENDIX F:**

**Written Comments and Responses** 

Name	Address			IC DESIGN HEARING PUBLIC COMMENTS	Description
Name	Address	Email	Affiliation	Comment	Response
Apostolos Paul Boukourakis	2208 and 2210 Fontaine Ave	prp.boukourakis@gmail.com	Property Owner	See attached letter	The reconfiguration of the parking lot at 2208 Fontaine Avenue is anticipated to be incorporated into future plans. The team understands the concern about parking and will continue to work with the Owner to minimize impacts.
Subhash "Sam" Desai	2201 Fontaine Avenue	sdesai59@yahoo.com	Property Owner/Business Owner	Owner noted that he wants to preserve as much parking as possible, as it is used to store vehicles for the automotive shop that is currently onsite.  Owner voiced concerns about impacts to parking along Maury side of property. Owner inquired how much of the parking along the Maury side will be lost?  Owner voiced concerns about potential impacts to "Exxon" sign near Maury/Fontaine corner. Will there be impacts to this sign and if so, where will it be relocated to?  Owner had concerns that proposed sidewalk improvements along Fontaine would encroach too far into property, making it too difficult for vehicles to maneuver through the entrance and access the gas pump closest to the street.  Owner had indicated that the gas pump closest to the street has already been struck multiple times by vehicles entering the parking lot due to its close proximity to the street and believes improvements will only make the issue worse.  Access to underground fuel tanks are located on NE side of parcel near entrance to property off of Maury Ave.  Owner mentioned that there is no real pattern to how fuel tankers access the site, besides that they generally enter and exit from different exits. Either	The project will seek to preserve as much parking as possible onsite. On Maury, the parking configuration is not anticipated to be changed as part of this project. The Exxon sign is not anticipated to be impacted, but if it is, the shift of it's location will be minor. The proposed Fontaine sidewalk improvements are within 1' of the existing sidewalk footprint, and in most
	2200 Jefferson Park Ave (			Hello, I am the new owner of Durty Nelly's Pub & Deli and would like to learn more about this project. Unfortunately, I am unable to attend the zoom meeting tomorrow. How can I learn more in writing? Cheers, Jordan	Jordan,  Thanks for reaching out in regards to the Fontaine Avenue Streetscape Project. A copy of tomorrow's pre-recorded presentation is posted on the project website (https://fontainestreetscape.com/design-public-hearing/). It provides a brief, "10 minute, overview of the project and would be a good starting point to learn more about the project as a whole. At tomorrow evenings meeting, this presentation will be followed by a question and answers session and a formal public comment period. We will also be posting a copy of the entire zoom webinar from tomorrow on the project website in the days following the meeting.  For particular impacts to the parcel Durty Nelly's is located on please see the attached drawing. Members of the project team met with the property owner last fall to talk about the project in detail and discuss potential impacts to the property. As you can see from the attachment, the proposed location of the new sidewalk adjacent to the property will encroach further into the property then it does today. As a result, I envision there to be some impacts to the parking spaces along the Fontaine Avenue side of the property.  If you have any further questions or would like to meet on site to discuss the proposed changes please do not hesitate to contact me.
Jordan Brunk	Durty Nelly's Pub)	durtynellysva@gmail.com	Property Renter		

Name	0 alalyses	Email	Affiliation	Commant	Desmana
Name	Address	Email	Armiation	Comment	Response
				I would remove the landscaped median just west of the Lewis street intersection and extend the left turn lane at JPA. Especially on football game days, the longer turn lane is essential to keep traffic moving. The landscape median will create a bottleneck.	
Andrew Vest		amvuva83@hotmail.com		Further, while the design is aesthetically pleasing, the main reason for roads is to allow vehicle traffic to flow smoothly through the space. Fontaine is a major commuter route. It appears that this design widens the roadway, but adds no additional automobile lanes. While the bike lanes seems like a good idea, there really isn't a need for bike lanes since riders can use side streets through the Piedmont neighborhood to get from JPA & Fontaine to the light at the Fontaine Ave Research Park. I would recommend a reversible center lane so that there are two full lanes available all the way to JPA from the Fontaine Ave Research Park.	Thank you for the comments. The proposed design extends the left turn lane beyond what is currently provided, while also adding the landscape median for safe pedestrian crossing. The public outreach to date has heavily favored the bike improvements, which also help achieve the project goals of creating a complete street that's also safe for pedestrians and bicyclists. This was the foundation of the funding support received from VDOT and the removal of these facilities would likely end the funding support.
	Brownfield Realty & Investment, Inc. Commercial Real Estate			I have one question so far on this. I am sure that Guadalajara, Atlas Coffee or I will have more.	
Hal Brownfield, CCIM	Brokers Post Office Box 7886 Charlottesville, VA 22906	hal@brownfieldrealty.com	Property Owner	As you may or may not be aware, our only access is from Fontaine. Our neighbor closed off our verbal agreement access from the rear when he purchased that property many years ago. Is there anything in your plan that	Currently we do not have anything in our plans that will restrict or prohibit left hand turning movements into and out of the property.
				This corridor is difficult for bicycles. With the enhancement of the Heywood and Foxhaven areas for mountain biking, along with O-Hill, more people are biking down Fontaine, and multiple spots are not very safe.  Please send me future updates.	Our intention is for this project to provide additional safety and comfort of
Leora Friedberg		leora.friedberg@gmail.com			bicyclists throughout the corridor.
Mike Callahan		mpcall20@gmail.com		Hi, I just submitted some comments for the design public hearing via the Survey Monkey Survey, but I am not sure it went through. If you don't see my responses, can you please let me know? Overall, great work. Really like the design. I just had a couple ideas, especially for the Fontaine/Maury/JPA intersection. My comments were focused on the eastern terminus. What is the actual terminus of the study area? Is the western approach to Maury/JPA and potential land configurations and crosswalks, etc. within the project limits? I guess my comment then is just do what you can to make that crossing safer/shorter. And if a bike box were possible, great. The eastern approach could especially use one.	The western approach to Maury/JPA is the end of the project on the eastern end. I do envision our improvements wrapping in the ADA ramps on those approaches as well as well as any updates to crosswalks that are needed as a result. We will not be making any physical improvements on the western leg of the intersection.
Matthew Gillikin		matthew.t.gillikin@gmail.com		Why doesn't this project include a separated bike lane with some sort of barrier between the bike lane and the care lane?	Two reasons make having a separated bike lane difficult in this area. The first is the access and turning radius needed for emergency vehicles to access the immediate and adjacent areas. Having a barrier reduces the width the emergency vehicles have to navigate and prohibits some necessary movements. Also, a curb separated facility was considered but with the frequency of driveways and other access points, it would have provided an inconsistent surface due to the frequent need to change grade for the access points. This was determined to be undesirable.
Alex Inman		aei7ag@gmail.com		How will this impact ingress and egress for UVA home football games? Based on the digital rendering, it does not appear the plan will allow police to split traffic into two inbound lanes prior to games as has been done in the past. Were special events considered during the plan's development? Was UVA consulted during the plan's development? Am I missing something? Please set me straight if there are still ways to split game traffic to allow for better management of left turns onto Maury Avenue and traffic continuing straight on JPA? Otherwise, based on experience, everyone should expect increased backup issues out to the Research Park and US 29.	UVA has been part of the Steering Committee for the project, and the team has had multiple conversations with them throughout the design of the project. It is anticipated that the bicycle lanes could be utilized as additional pavement space to move vehicles away from UVA's campus after large events. This approach has yet to be finalized.

Nama	0 dalugge	Feesil	Affiliation	Commant	Permanea
Name	Address	Email	Affiliation	Comment	Response
		fitzpatrickkm@gmail.com;		Thanks for hosting the Fontaine streetscaping meeting the other day.  My wife and I are in the process of taking over business operations at Atlas Coffee, with a scheduled close date of 6/30/21, and I wanted to reach out to make sure the two of us could be looped into future meetings or communication with business owners along that stretch of Fontaine  It will be completely turnkey as far as what the ownership change will look like for the coffee shopno changes in company name, signage, menu, construction, etc. at this time.  Please let me know if there are any upcoming meetings you're planning or if it would be helpful to have a quick call at some point to bring us up to speed	Thanks for taking the time to reach out in regards to the Fontaine Streetscape project. I appreciate you letting me know about the changes in ownership, as I have tried to be proactive in my communications with property and business owners in that stretch of Fontaine. Lorie has been a member of the project steering committee to date. I can certainly look into having you involved in the future if she is turning the business over to you. Additionally, members of the design team met on site with the property owner, Hal Brownfield, in the fall of last year to discuss potential impacts. At this time, we do anticipate the location of the new sidewalk to encroach into the property further than it does today. I think the new sidewalk will likely be in the vicinity of where the first parking spot is located today (I know there are some planter boxes and seats in that area currently). I have attached a copy of the applicable plan sheets and aerial imagery that may give you a better understand of what the impacts may be. Upon review, if you would like to discuss this in further detail I'd be happy to set something up virtually or in
Kevin and Mimi Fitzpatrick		fitzpatrick.mimi@gmail.com	Property Owner	beyond what the current owner, Lorie, has shared with us.	the field.
Chris Nichols		nicholschrisw@gmail.com	Troperty Owner	I'm particularly interested in learning when ground breaking is scheduled as soon as that date is available. Thank you.	Further details on exactly when the construction will begin will be available as the project evolves. It is currently anticipated for the Spring of 2023, though some utility relocations will take place prior to this date.
Ryan Casey	2313 Fontaine Ave	ryan@ryancasey.net	Property Owner	1. I am concerned about removing on-street parking with the surrounding streets being permit parking only. Will residents of Fontaine Ave be able to get permits for adjacent streets? Why was on-street parking removed?  2. Without on-street parking, where will UPS/FedEx/USPS delivery trucks park? What about moving trucks for residents moving in and out?  3. Would you consider lowering the speed limit to 25mph as most if not all streets with residential houses in the City are?  4. Will the city be maintaining the planters on the street?  5. Will storm water be drained off of the road and not into residents driveways? We currently have issues with storm water running down our driveway.  6. The height, length and style of the metal fence between Montpelier and Lewis does not seem to fit an entrance corridor. They also rust, require maintenance, etc. Can the elevation of the street not be changed as much such that a fence is not required or at least reduce the length of the fence? Currently I believe only 1 property on the south side of the street requires a fence with the sidewalk.	1. On-street parking was removed due to the feedback received from the community during public outreach. At this time the City is not planning to extend parking permits to residents of Fontaine Avenue. Currently, Piedmont Avenue N and Price Ave are the only two streets in the vicinity of the project where residential parking permits are in place. Lewis St, Montpelier St, Apple Tree Rd & Piedmont Ave S all have unpermitted street parking. Upon project completion City staff will monitor the situation to see if additional permits need to be issued.  2. It is anticipated that deliveries and other temporary vehicles could utilize the bike lanes.  3. The traffic data was analyzed and indicated that there was good compliance with the existing speed limit.  4. The City will maintain planters within the City right-of-way.  5. Curb and gutter will be added along the length of the project to capture stormwater from the roadway and pipe it into the existing stormwater system.  6. The final aesthetic of the fencing has not been determined. This will be considered moving forward. The street elevation cannot be lowered much beyond the current elevation in this location due to existing utilities under the roadway and not wanting to incur the cost to relocate them to a deeper elevation.
Matthew Gillikin		matthew.t.gillikin@gmail.com		Please include a separated bike lane with this project. The current design is not safe for cyclists and will not encourage bike use.	Two reasons make having a separated bike lane difficult in this area. The first is the access and turning radius needed for emergency vehicles to access the immediate and adjacent areas. Having a barrier reduces the width the emergency vehicles have to navigate and prohibits some necessary movements. Also, a curb separated facility was considered but with the frequency of driveways and other access points, it would have provided an inconsistent surface due to the frequent need to change grade for the access points. This was determined to be undesirable.
Peter Ohlms	809 Belmont Ave	pohlms@gmail.com	ВРАС	But what happens on the west side, exactly? Can the south side sidewalk improvement be extended west of Westerly to where the road widens out?	The project ends at the City limits due to the scoping of the project and SmartScale funding source. Discussions with Albemarle County have occurred and are continuing to determine if there is the possibility of extending facilities beyond the City limits.

				C DESIGN HEARING PUBLIC CONNINIENTS	
Name	Address	Email	Affiliation	Comment	Response
				But what happens on the west side, exactly? Can the eastbound bike lane	
				begin west of Westerly? The westbound bike lane buffer should be dashed as	
				shown in the overview image, not as is shown on the 60% plan sheet. (I guess	The project ends at the City limits due to the scoping of the project and
					SmartScale funding source. Discussions with Albemarle County have occurred
				this bike lane entirely west of Mimosa?) Also, eastbound approaching	and are continuing to determine if there is the possibility of extending
				Maury, the bike lane lines should be dashed where the right turn lane begins,	
Peter Ohlms	809 Belmont Ave	pohlms@gmail.com	BPAC	and green conflict zone markings should be added.	submissions and ensured to be within the City's guidelines.
				I cannot find proposed plans for the project. Thus I'm not sure what changes	
				are proposed for the Fontaine Corridor. In general, however, I'd like to point	
				out that the most significant current problem on Fontaine is vehicular	
				congestion, particularly in the morning and late afternoon when commuters	
				are driving to and from work. I walk daily in the neighborhood and I'm also a	
				cyclist, so I'm supportive of efforts to provide improvements to	
				accommodate pedestrians and bicycles. However, I believe it will be	Plans can be found on the project website, www.fontainestreetscape.com.
				extremely undesirable for any changes to result in additional vehicular	The project represents a balance of all users with a goal of making the
Todd Bullard	2510 Jefferson Park Avenue	bullard@vmdo.com		congestion along Fontaine Avenue.	corridor better for everyone.
				First, thank you for the thoughtful design. This is very exciting for the	
				neighborhood. You have done great work to balance the modes within the	
				ROW. I have just a few brief comments/ideas to consider in final design: 1)	
				There is a path on the west end of the study area (south side of Fontaine). Is	
				there a way to link this to the bike lane? What are the county's long-term	
				plans? I wonder if they are envisioning this as a true shared use path in the	
				future. In which case, it would be ideal to allow it to link to the proposed bike	
				lane somehow, rather than having a short gap there. 2) At Piedmont Avenue,	
				did you give consideration to a pedestrian median refuge island? Would it be	
				possible to have one if the islands that channel the bicycle lanes were	
				removed? Where tradeoffs are needed, I would prefer to see the pedestrians	
				prioritized over bicycles (although both are important and I understand it's a	
				challenge to squeeze everything within the ROW). 3) The intersection of	
				Fontaine and Maury/JPA is in my opinion the most challenging for bikes and	
				pedestrians in the study area, and maybe in the entire neighborhood. The	
				west side crosswalk is diagonal, increasing its length. It also can be a long wait	
				time for pedestrian to get the signal to cross. A few ideas to consider in final	
				design are: - A bike box for eastbound bikes turning to Maury Tightening of	Thank you for the comments. 1) The project ends at the City limits due to the
				the turning radius to slow traffic Straightening of the existing crosswalk to	scoping of the project and SmartScale funding source. Discussions with
				shorten the distance Depict the crosswalk on the next iteration of plans	Albemarle County have occurred and are continuing to determine if there is
				Consider a combined thru/right turn lane for east bound Fontaine traffic at	the possibility of extending facilities beyond the City limits. 2) The concept for
				JPA. This would shorten the crossing distance and perhaps allow for a median	
				refuge island. While it may not be an ideal situation for vehicular traffic, I feel	
				pedestrians should be the emphasis in this area. Thanks again. Great work	area. We are continuing to evaluate this area and will further update it for
Mike Callahan	304 Huntley	mpcall20@gmail.com		thus far.	upcoming submissions.
THINC Callallall	304 Halliney	прешеощения		This is a good project, and I support it as presented. With a few other	apconning submissions.
	000 0 1		2246	improvements as noted, it could be a great project (but would probably go	
Peter Ohlms	809 Belmont Ave	pohlms@gmail.com	BPAC	over budget).	Thank you!
				I would ask all decision makers to consider biking this stretch of road from	
				Fontaine to UVA during busy hours and ask themselves if they feel safe, and	We understand your concerns and hope this project will minimize the safety
Michael Cosner	1263 Redfields Road			would they let their families bike there.	concerns for all users
				Very happy to see move to multi-modal. Concern with the landscaping	
				between Summit and the County line. There is an attachment to the green	
				gateway to the City and there is a concern with the more formal landscape	
				with a retaining wall is a significant change in character. The landscaping	The vertical wall was determined in order to minimize property impacts.
Soott Clark	Masterly Avenue		Dranarty Our	design needs to move beyond a simple vertical wall to a less geometric	Landscaping has not been finalized and a less formal approach can be
Scott Clark	Westerly Avenue		Property Owner	landscaping with possibly a step wall. *	considered.

Name	Address	Email	Affiliation	Comment	Response
				Very excited about this project and how SmartScale projects can be improved	
				through public's participation. Current configuration does not create a safe	
				condition for walkers and bicyclists. This is a line between active recreation	
			Piedmont	and transportation with close proximity to several trails. These public access	
			Environmental	areas add up to 2,200 acres of recreational use. Please further research the	Landscaping has not been finalized and the impact of solar panels on higher
Christopher Hawk			Council	impacts of higher canopy trees on solar panel installation. *	canopy trees will be considered.
				A terraced approach with vines and ivy would be an improvement over the	
				current retaining wall. To dress it up, you need more than what is currently	The landscaping has not been finalized and alternative plantings will be
Tom Bninski	Fontaine Avenue		Property Owner	projected. *	considered.
				Bottleneck area where the wall is going to be, this is the main corridor for	
				football games and stuff like that. There could be some graffiti to welcome	
				people to the area. If it's going to be a large wall, we could welcome our	The retaining wall is currently under design and has not been finalized.
John Ornelas				tourists, football fanatics and others coming into the city. Just an idea. *	Aesthetics will be determined during the final design.
				* Comments have been paraphrased from the Design Public Hearing	
				recording found at https://boxcast.tv/channel/vabajtzezuyv3iclkx1a to	
				address the concerns in the comments. Full versions of the comments can be	
				found on the recording.	

#### RIGHT OF WAY DATA SHEET

ROUTE: FONTAINE AVENUE STREET IMPROVEMENTS	PROJECT: 109484
COUNTY/CITY: CHARLOTTESVILLE	VDOT#.: U000-104-296
COMPILED BY: RUMMEL, KLEPPER & KAHL, L.L.P.	DATE: 07/08/2020
REVISED BY:	DATE:
REVISED BY:	DATE:

SH+17 1A OF 135

-Y DATA SHEFT

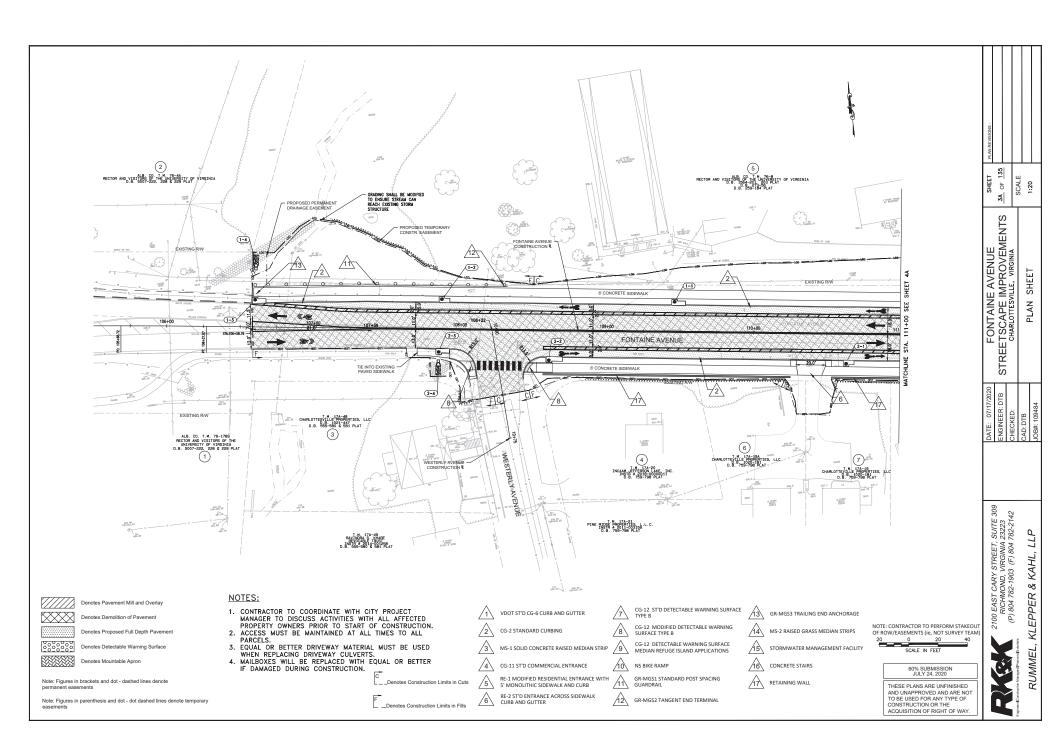
RIGHT 0-

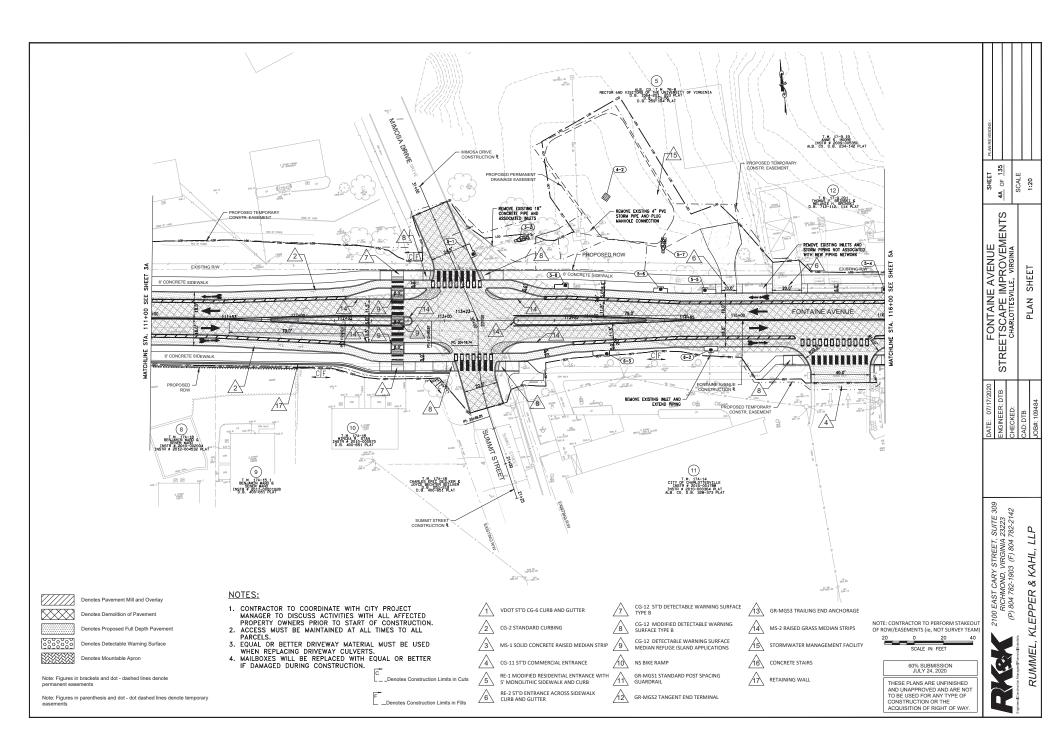
RUMMEL, KLEPPER & KAHL, LLP

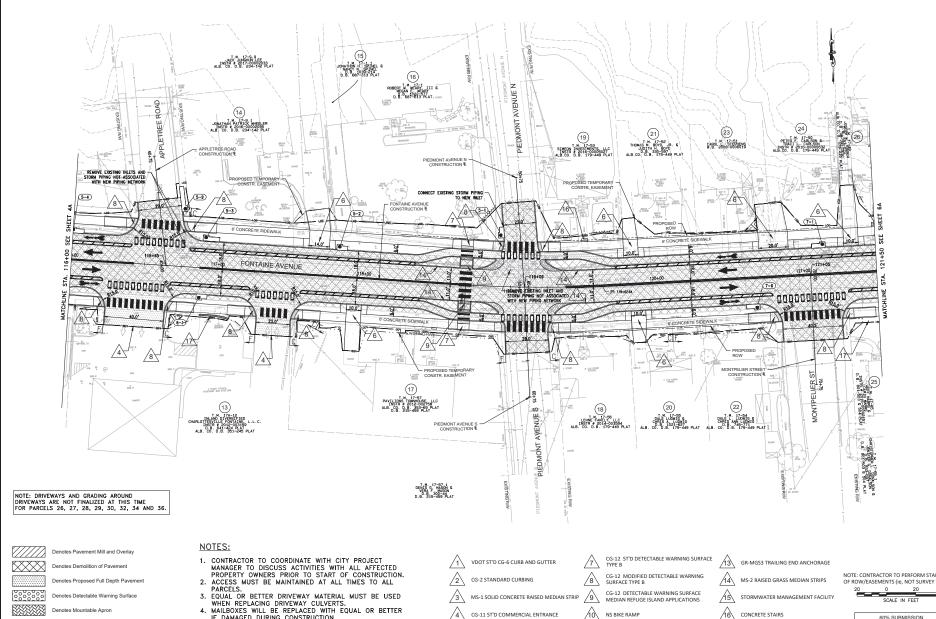
			T													INC VIOLD DI					DATE.		<u> </u>	┿
												AREA											၂ တ	
DADCEI NO	LANDOMAICD	SHEET NO.	TOTAL	CCC T	AKING	CEE DEA	AAINDER	DEDM	IANENT	TEMP	ODARV	1			EASEMENTS	UTI	ILITY					PROFFERS	É	
PARCEL NO.	LANDOWNER	SHEET NO.	TOTAL	PEE II	AKING	FEE KEN	IAINDER	FERIV	I ANEIVI	TEIVIFORART		VED	ZON	VA. DOMINION PWR. COMCAST					ALDENAND	RLE COUNTY	FROFFERS	1 111		
			ACRES OR SQUARE FEET	SQ. FEET	ACRES	SQ. FEET	ACRES	SQ. FEET	ACRES	SQ. FEET	ACRES	SQ. FEET	ACRES	SQ. FEET	ACRES	SQ. FEET	ACRES	SQ. FEET	ACRES	SQ. FEET	ACRES	YE S/ NO	AVENUE APROVEME	∢ :
001	RECTOR AND VISITORS OF THE UNIVERSITY OF VIRGINIA	12																					I⊇ÿ	<u> </u>
002	RECTOR AND VISITORS OF THE UNIVERSITY OF VIRGINIA	12																						윤 .
003	CHARLOTTESVILLE PROPERTIES, LLC	12																					III &	>   !
004	INCAAM JEFFERSON LAKE, INC.	12																					[4 ₽	-11
005	RECTOR AND VISITORS OF THE UNIVERSITY OF VIRGINIA	12 & 13	0.535	91	0.002			10010	0.230	13222	0.304												FONTAINE A	ゴー・
006	CHARLOTTESVILLE PROPERTIES, LLC	12	0.005							218	0.005												15	- I ·
007	CHARLOTTESVILLE PROPERTIES, LLC	12	0.011							461	0.011												I들뿐	∸ l
008	BENJAMIN WARD & SENEM WARD	13	0.002	11	0.000					75	0.002												12 2	5
009	BENJAMIN WARD & SENEM WARD	13	0.003	61	0.001					87	0.002												コンご	ᇍ
010	MIRCEA R. STAN	13	0.015	488	0.011					161	0.004												10 o	≰I.
011	CITY OF CHARLOTTESVILLE	13	0.029							1267	0.029												正压	ت   ت
012	THOMAS P. BRINSKI & MELANIE H. BRINSKI	13	0.006							245	0.006												1 "	
013	INLAND DIVERSIFIED CHARLOTTESVILLE FONTAINE, LLC	14	0.027							1177	0.027											_		- 1 3
014	JONATHAN PATRICK WHEELER	14	0.011							491	0.011											_	1 🖺	
015	JONATHON H. SPINEL & NANCY N. SPINEL	14	0.002							92	0.002												(v)	
016	ROBERT W. WEARY, III & MEGAN E. WEARY	14	0.017	19	0.000					705	0.016													
017	PAVILIONS TOWNHOUSE, LLC	14	0.018	1 13	0.000					767	0.018								1		1	+	0	
018	LEHNE FAMILY, LLC	14	0.010	225	0.005					211	0.005							_	1		1		7/202 DTB	
019	THOMAS M. BOYD, JR. & JUDITH H. BOYD	14	0.016	409	0.009					276	0.006							_					≥   □	
020	DALE LUDWIG & CHRIS A. LUDWIG	14	0.013	260	0.006					299	0.007							_				-		۔ ان
021	THOMAS M. BOYD, JR. & JUDITH H. BOYD	14	0.015	401	0.009					256	0.006							+					DATE: 07/17 ENGINEER: [	뾔삠
022	DALE L. LUDWIG	14	0.013	270	0.005					319	0.007							_				-	1215	
023	CAROL L. STEPHENS	14	0.014	392	0.000					209	0.005											-	[≾ ă	되동
024	PETER E. CARLSON & TRACI L. CARLSON	14	0.014	387	0.009					415	0.010												1-1-1	0 0
025	JEFF MARRS & CARIN MARRS	14 & 15	0.019	765	0.003					58	0.010							_					1	
026	JOSEPH W. TRAGER	14 & 15	0.013	75	0.018			1		440	0.001	+		+				+	1		1		1	
027	JOSEPH W. TRAGER	15	0.012	84	0.002					627	0.010	_		1				_					1	
027	NELLIE R. HOUCHENS	15	0.014	88	0.002					510	0.014							_	_			+	1	
029	MEGAN SPEDDEN	15	0.001	35	0.002					13	0.000	-						-	-			+	1	
030	ERIC D. DEGLAU & MARGARET W. DEGLAU	15	0.001	33	0.001	-		+	-	281	0.006	1					-	+	1		+		1	
030	FREDERICK HUNDLEY QUARLES, III & HOLLACE H. QUARLES	15	0.025	340	0.001	+				756	0.006	_						_	+		-		<b>├</b>	
031	BRAMANTE REAL ESTATE CO., LLC	15	0.025	409	0.008					274	0.017							_	_				309	_
032	JOANNE M. HANNAFIN & LAURENCE D. HANNAFIN	15	0.017	345	0.009		_			393	0.006	_		_			_	_	_		_		60	42
033	KEITH LANCASTER, KRISTEN W. LANCASTER, PAUL G. HERBET &		0.024	345	0.008					716	0.009												SUITE.	32-7.1
	SYLVIA P. HERBET							-				-					-		-		-	+	8.21	2
035	GIL SIEGEL & NEOMI SIEGAL	15	0.025			-		-		1095	0.025			-							-		[□ ≥ ]	2
036	DAVID L. HUGHES	15	0.021	333	0.008					581	0.013							+					1 12 6 6	۵
037	H&F, LLC	15	0.016							697	0.016												F & .	F
038	DAVID L. HUGHES	15	0.010	441	0.010							_						_					0, 2	33
039	PAUL'S RENTAL PROPERTIES, LLC	16	0.004	27	0.001					151	0.003	-					-		-		-		8 6	2
040	PAUL'S RENTAL PROPERTIES, LLC	16	0.008	235	0.005					129	0.003								1				186	4
041	LIEBIG INTERNATIONAL, INC.	16	0.009	367	0.008					10	0.000	-						+					100 EAST CARY STREET, S RICHMOND, VIRGINIA 2.	2
042	VAPARC, LLC	16	0.016	590	0.014					123	0.003	-							1				1 84.	2
043	CHARLOTTESVILLE REALTY CORPORATION	16	0.024	738	0.017					301	0.007	-						_	-				1 2 2	ž
044	SAIGANESH, LLC	16	0.005	204	0.005																		00, 0	F.
																							21	

60% SUBMISSION JULY 24, 2020

THESE PLANS ARE UNFINISHED AND UNAPPROVED AND ARE NOT TO BE USED FOR ANY TYPE OF CONSTRUCTION OR THE ACQUISITION OF RIGHT OF WAY.







2100 EAST CARY STREET, SUITE 30 RICHMOND, VIRGINIA 23223 (P) 804 782-1903 (F) 804 782-2142 LLP RUMMEL, KLEPPER & KAHL,

135 Р 2A

FONTAINE AVENUE ETSCAPE IMPROVEMENTS CHARLOTTESVILLE, VIRGINIA

STREE

SHEET

Denotes Mountable Apron

Note: Figures in brackets and dot - dashed lines denote

Note: Figures in parenthesis and dot - dot dashed lines denote temporary easements

IF DAMAGED DURING CONSTRUCTION.



<u>/</u>5\ 6 \_\_Denotes Construction Limits in Fills

CG-11 ST'D COMMERCIAL ENTRANCE

RE-1 MODIFIED RESIDENTIAL ENTRANCE WITH 5' MONOLITHIC SIDEWALK AND CURB

RE-2 ST'D ENTRANCE ACROSS SIDEWALK CURB AND GUTTER

NS BIKE RAMP

GR-MGS1 STANDARD POST SPACING GUARDRAIL

GR-MGS2 TANGENT END TERMINAL

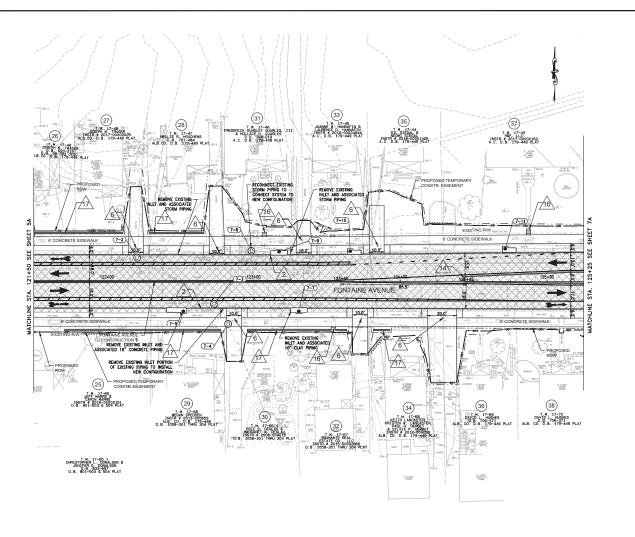
CONCRETE STAIRS

17 RETAINING WALL

NOTE: CONTRACTOR TO PERFORM STAKEOUT OF ROW/EASEMENTS (ie, NOT SURVEY TEAM

60% SUBMISSION JULY 24, 2020

THESE PLANS ARE UNFINISHED AND UNAPPROVED AND ARE NOT TO BE USED FOR ANY TYPE OF CONSTRUCTION OR THE ACQUISITION OF RIGHT OF WAY





Denotes Pavement Mill and Overlay

Denotes Demolition of Pavement

Denotes Proposed Full Depth Pavement

Denotes Detectable Warning Surface

Denotes Mountable Apron

Note: Figures in brackets and dot - dashed lines denote

Note: Figures in parenthesis and dot - dot dashed lines denote temporary easements

#### NOTES:

- CONTRACTOR TO COORDINATE WITH CITY PROJECT MANAGER TO DISCUSS ACTIVITIES WITH ALL AFFECTED PROPERTY OWNERS PRIOR TO START OF CONSTRUCTION.
- ACCESS MUST BE MAINTAINED AT ALL TIMES TO ALL PARCELS.
   EQUAL OR BETTER DRIVEWAY MATERIAL MUST BE USED
- WHEN REPLACING DRIVEWAY CULVERTS.
  4. MAILBOXES WILL BE REPLACED WITH EQUAL OR BETTER IF DAMAGED DURING CONSTRUCTION.



\_\_Denotes Construction Limits in Fills

VDOT ST'D CG-6 CURB AND GUTTER

CG-2 STANDARD CURBING

MS-1 SOLID CONCRETE RAISED MEDIAN STRIP

CG-11 ST'D COMMERCIAL ENTRANCE

RE-1 MODIFIED RESIDENTIAL ENTRANCE WITH 5' MONOLITHIC SIDEWALK AND CURB <u>/</u>5\ RE-2 ST'D ENTRANCE ACROSS SIDEWALK CURB AND GUTTER

CG-12 ST'D DETECTABLE WARNING SURFACE TYPE B

CG-12 MODIFIED DETECTABLE WARNING SURFACE TYPE B

CG-12 DETECTABLE WARNING SURFACE MEDIAN REFLIGE ISLAND APPLICATIONS

NS BIKE RAMP

GR-MGS1 STANDARD POST SPACING GUARDRAIL

GR-MGS2 TANGENT END TERMINAL

GR-MGS3 TRAILING END ANCHORAGE

MS-2 RAISED GRASS MEDIAN STRIPS

STORMWATER MANAGEMENT FACILITY

CONCRETE STAIRS

17 RETAINING WALL

NOTE: CONTRACTOR TO PERFORM STAKEOUT OF ROW/EASEMENTS (ie, NOT SURVEY TEAM

SCALE IN FEET

60% SUBMISSION JULY 24, 2020

THESE PLANS ARE UNFINISHED AND UNAPPROVED AND ARE NOT TO BE USED FOR ANY TYPE OF CONSTRUCTION OR THE ACQUISITION OF RIGHT OF WAY



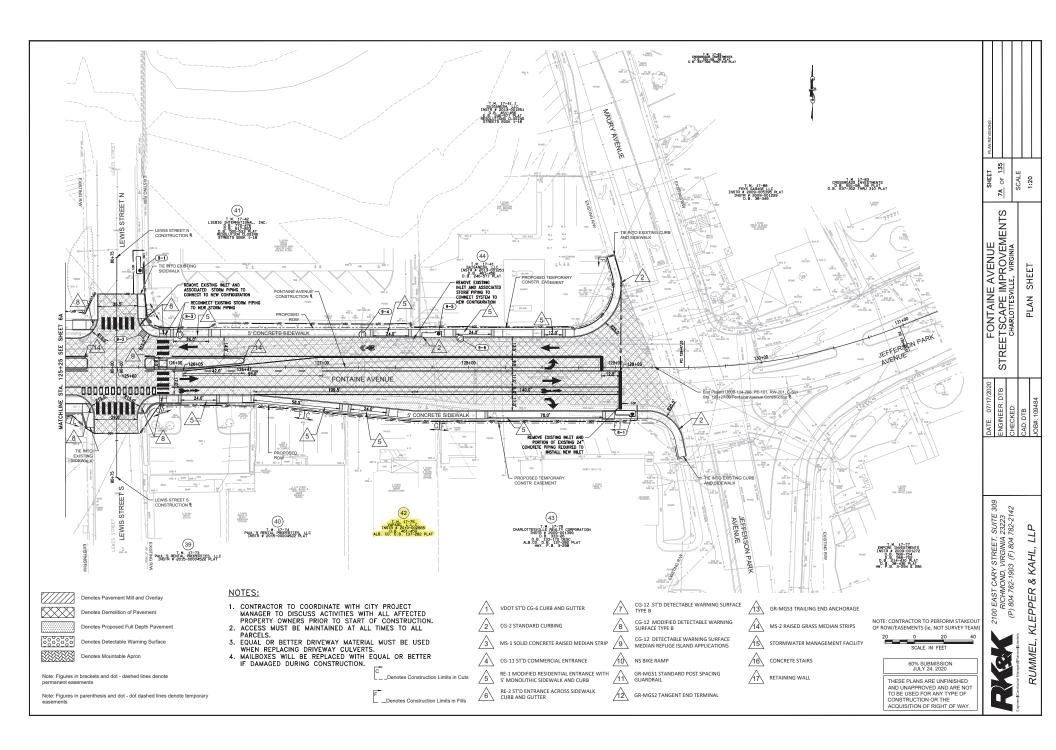
LLP

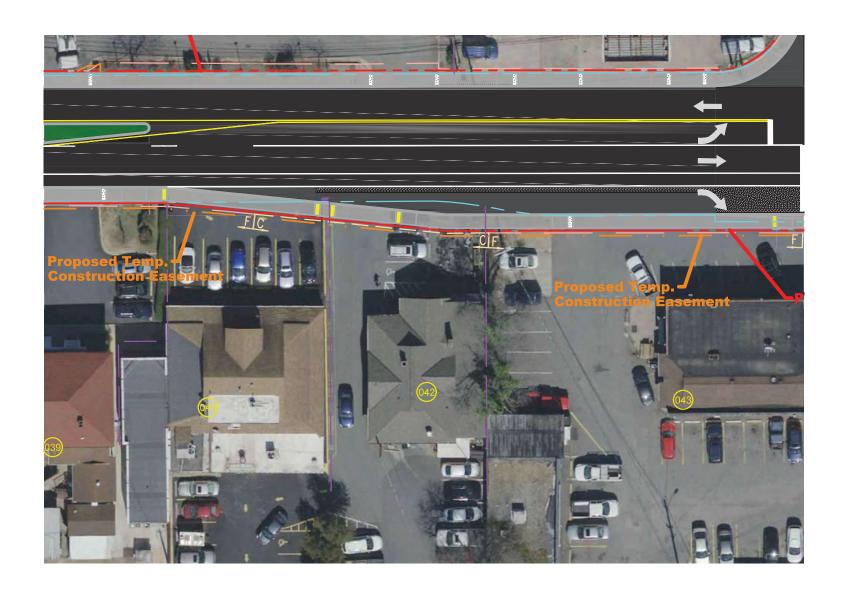
135 Р

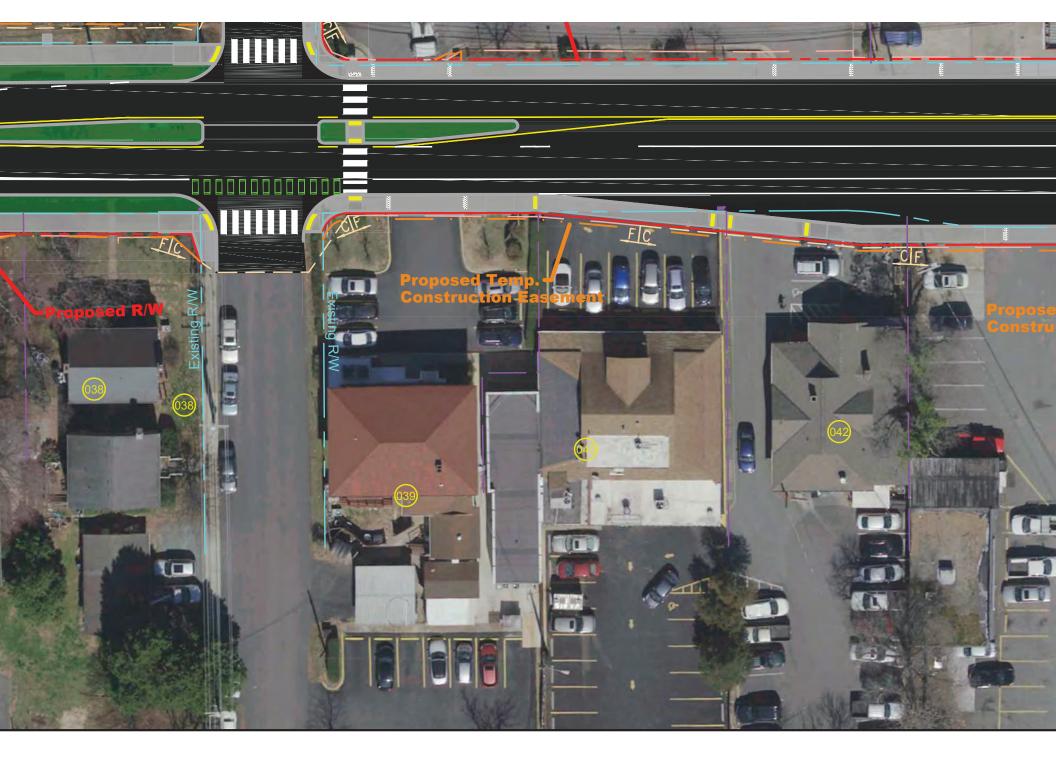
6A

FONTAINE AVENUE STREETSCAPE IMPROVEMENTS CHARLOTTESVILLE, VIRGINIA

SHEET







May 3, 2021

Kyle Kling, Transportation Project Manager City of Charlottesville City Hall 610 E. Market St. Charlottesville, VA 22902

Dear Mr. Kyle Kling,

I received your certified letter regarding the Fontaine Project virtual meeting to be held on May 12, 2021. I understand you want to widen the road on Fontaine Avenue. I have two properties there: 2210 and 2208 Fontaine Avenue. I worked eighteen hours a day, seven days a week, in restaurants to be able to pay my mortgages and the interest rates on these properties, which was 9.5% when I was paying them off. In 2017, the City of Charlottesville doubled the taxes on these specific properties without considering whether or not we would be able to pay them at such an increase. Rental properties do not bring in that kind of profit nowadays. Especially since covid in March 2020, with rental discounts, rent freezes, etc. they operate to pay real estate taxes, building insurance, and repairs needed for them. Also, the 2208 Fontaine Avenue property was vacant for two years; I was not making anything off of it for this time period. However, you still wanted the full amount of real estate taxes on this property; there was no discount on those, even though this property was not bringing in any money. Now that I am eighty-five-years-old and trying to live off of these properties, this project would render them unleasable if the front parking spaces were to disappear.

The 2208 Fontaine Avenue property has 120 seats and requires on average 15 employees to operate a restaurant of that square footage. As it is, there are only 23 parking spaces for this building. The ADA require us to have two handicap parking spaces in the front of the building; one for parking and one for unloading. In fact, the International Resource Center in Charlottesville threatened to sue us in October 2019 if we placed the handicap parking in the rear of the building for 2208-2210 and not the front. If you subtract these from the original 23, there are only 21 spaces left for the rest of the customers, since handicap parking spaces cannot be used by anyone else who is not disabled. Even if customers are staggered, 21 spaces still are not enough to accommodate them during lunch or dinner or weekend brunch rush. When I last ran this particular property with my family as The Breakfast House, I resorted to telling my employees NOT to drive to work, so we could save spaces for customers. This was not feasible when walking was too far for them and paying for a cab or Uber was too expensive. I even resorted to paying for some employees' cab or Uber rides when they had to work rush hour and we just did not have the spaces to spare for their own vehicles. I also had customers call to complain that they showed up to eat but had to leave because they could not find a place to park during our busy times, like weekends. If this lack of parking spaces weren't already enough, the Fontaine project now wants to take what little we have in the front of our building. I understand you want to expand the road but please be fair and take an equal amount from both sides of Fontaine Avenue to lessen the amount taken just from me or start the turn lane further down the road so as taking less spaces and not all the front spaces from 2208 Fontaine. This property is currently rented and my tenant already complains about the lack of parking spaces there. If you take more of them through this Fontaine project, he plans to leave my property in search of a different place to rent. No one will want to rent these properties again, if existing tenants leave because what current parking spaces they have are taken away from them.

When we met at the property in September 2020, I explained to you that taking out all 6 parking spaces in front of 2208 Fontaine was just not feasible as a property owner. You said you and your team would re-design the plans so you could figure out a way to leave at least some spaces in the front. This is my official request that at least 2-3 parking spaces be left in the front parking lot of 2208 Fontaine Ave. Ideally, to operate the business we would need 3 parking spaces in the front as a minimum; two for handicap parking and one for take-out/carry out as in a post-covid era most restaurant sales are now for delivery and take-out which means quick 5-10 min parking.

Please take this letter into consideration and think about how my properties will be destroyed if you do not revise the current Fontaine project plans from taking away current measurements from property owners. I have worked my whole life to make these properties functional but they will be destroyed if your current plan is not revised.

Thank You,

**Apostolos Paul Boukourakis** 

Jus Bus

(Property Owner)

From: Todd Bullard <bullard@vmdo.com>
Sent: Sunday, May 23, 2021 8:03 AM

**To:** Kling, Kyle

**Subject:** Fontaine Avenue Streetscape Project

**WARNING:** This email has originated from **outside of the organization**. Do not click links or open attachments unless you recognize the sender and know the content is safe.

Kyle,

I live on JPA a short walk from Fontaine Avenue. I went to the project website (<a href="https://fontainestreetscape.com/project-information/">https://fontainestreetscape.com/project-information/</a>) but I cannot find proposed plans for the project. Thus I'm not sure what changes are proposed to the Fontaine Corridor.

I general, however, I'd like to point out that the most significant current problem on Fontaine is vehicular congestion, particularly in the morning and late afternoon when commuters are driving to and from work. I walk daily in the neighborhood and I'm also a cyclist, so I'm supportive of efforts to provide improvements to accommodate pedestrians and bicycles. However, I believe it will be extremely undesirable for any changes to result in additional vehicular congestion along Fontaine Avenue.

Thank you,

Todd W. Bullard, AIA 2510 Jefferson Park Avenue Charlottesville, VA 22903

434.960.5709 (M)

From: Alex Inman <aei7ag@gmail.com>
Sent: Thursday, May 13, 2021 5:46 PM
To: contact@fontainestreetscape.com

**Subject:** New Fontaine Streetscape Contact Form Entry

**WARNING:** This email has originated from **outside of the organization**. Do not click links or open attachments unless you recognize the sender and know the content is safe.

N	a	m	ıe
1.4	а		ıc

Alex Inman

#### **Email**

aei7ag@gmail.com

#### **Comment or Message**

How will this impact ingress and egress for UVA home football games? Based on the digital rendering, it does not appear the plan will allow police to split traffic into two inbound lanes prior to games as has been done in the past. Were special events considered during the plan's development? Was UVA consulted during the plan's development? Am I missing something? Please set me straight if there are still ways to split game traffic to allow for better management of left turns onto Maury Avenue and traffic continuing straight on JPA? Otherwise, based on experience, everyone should expect increased backup issues out to the Research Park and US 29.

From: Andrew Vest <amvuva83@hotmail.com>

**Sent:** Tuesday, May 11, 2021 10:17 PM contact@fontainestreetscape.com

**Subject:** New Fontaine Streetscape Contact Form Entry

**WARNING:** This email has originated from **outside of the organization**. Do not click links or open attachments unless you recognize the sender and know the content is safe.

#### Name

Andrew Vest

#### **Email**

amvuva83@hotmail.com

#### **Comment or Message**

I would remove the landscaped median just west of the Lewis street intersection and extend the left turn lane at JPA. Especially on football game days, the longer turn lane is essential to keep traffic moving. The landscape median will create a bottleneck.

Further, while the design is aestheically pleasing, the main reason for roads is to allow vehicle traffic to flow smoothly through the space. Fontaine is a major commuter route. It appears that this design widens the roadway, but adds no additional automobile lanes. While the bike lanes seems like a good idea, there really isn't a need for bike lanes since riders can use side streets through the Piedmont neighborhood to get from JPA & Fontaine to the light at the Fontaine Ave Research Park. I would recommend a reversible center lane so that there are two full lanes available all the way to JPA from the Fontaine Ave Research Park.

From: Jordan Brunk <durtynellysva@gmail.com>

**Sent:** Monday, May 10, 2021 5:41 PM **To:** contact@fontainestreetscape.com

**Subject:** New Fontaine Streetscape Contact Form Entry

**WARNING:** This email has originated from **outside of the organization**. Do not click links or open attachments unless you recognize the sender and know the content is safe.

N	a	n	n	e
	u		ш	•

Jordan Brunk

#### **Email**

durtynellysva@gmail.com

#### **Comment or Message**

Hello,

I am the new owner of Durty Nelly's Pub & Deli and would like to learn more about this project. Unfortunately, I am unable to attend the zoom meeting tomorrow. How can I learn more in writing?

Cheers,

Jordan

From: Leora Friedberg <leora.friedberg@gmail.com>

**Sent:** Thursday, May 13, 2021 8:25 AM **To:** contact@fontainestreetscape.com

**Subject:** New Fontaine Streetscape Contact Form Entry

**WARNING:** This email has originated from **outside of the organization**. Do not click links or open attachments unless you recognize the sender and know the content is safe.

#### Name

Leora Friedberg

#### **Email**

leora.friedberg@gmail.com

#### **Comment or Message**

This corridor is difficult for bicycles. With the enhancement of the Heywood and Foxhaven areas for mountain biking, along with O-Hill, more people are biking down Fontaine, and multiple spots are not very safe.

Please send me future updates.

**From:** matthew gillikin <matthew.t.gillikin@gmail.com>

**Sent:** Monday, May 31, 2021 3:39 PM contact@fontainestreetscape.com

**Subject:** New Fontaine Streetscape Contact Form Entry

**WARNING:** This email has originated from **outside of the organization**. Do not click links or open attachments unless you recognize the sender and know the content is safe.

#### Name

matthew gillikin

#### **Email**

matthew.t.gillikin@gmail.com

#### **Comment or Message**

Please include a separated bike lane with this project. The current design is not safe for cyclists and will not encourage bike use.

From: Ryan Casey <ryan@ryancasey.net>
Sent: Sunday, May 23, 2021 3:42 PM

To: Kling, Kyle

**Subject:** Public Comment on Fontaine Ave Streetscape

\*\* WARNING: This email has originated from outside of the organization. Do not click links or open attachments unless you recognize the sender and know the content is safe.\*\*

Hi,

Thank you for posting the Fontaine Streetscape Animation and related materials to the web site.

Please find comments on the Fontaine Streetscape Project.

- 1. I am concerned about removing on-street parking with the surrounding streets being permit parking only. Will residents of Fontaine Ave be able to get permits for adjacent streets? Why was on-street parking removed?
- 2. Without on-street parking, where will UPS/FedEx/USPS delivery trucks park? What about moving trucks for residents moving in and out?
- 3. Would you consider lowering the speed limit to 25mph as most if not all streets with residential houses in the City are?
- 4. Will the city be maintaining the planters on the street?
- 5. Will storm water be drained off of the road and not into residents driveways? We currently have issues with storm water running down our driveway.
- 6. The height, length and style of the metal fence between Montpelier and Lewis does not seem to fit an entrance corridor. They also rust, require maintenance, etc. Can the elevation of the street not be changed as much such that a fence is not required or at least reduce the length of the fence? Currently I believe only 1 property on the south side of the street requires a fence with the sidewalk.

Please confirm receipt of these comments.

Thank you for your time,
-Ryan Casey

From: Hal Brownfield < hal@brownfieldrealty.com>

**Sent:** Wednesday, May 12, 2021 4:21 PM

To: Kling, Kyle

Cc: Amy Samberg; Owen Peery; Gilbert López; John Ornelas; Lorie Craddock; Michael Manto

**Subject:** Re: Fontaine Ave Streetscape Project

**WARNING:** This email has originated from **outside of the organization**. Do not click links or open attachments unless you recognize the sender and know the content is safe.

Thank you

Hal Brownfield, CCIM Brownfield Realty & Investment, Inc. Commercial Real Estate Brokers Post Office Box 7886 Charlottesville, VA 22906

(office) 434-971-5830 (fax) 434-977-5246

Please note that our address has changed to Post Office Box 7886, Charlottesville, VA 22906

Licensed as a Real Estate Broker in the Commonwealth of Virginia

Please DO NOT read, copy or disseminate this communication unless you are the intended addressee. This e-mail communication contains confidential and/or privileged information intended only for the addressee. If you have received this communication in error, please notify me immediately via e-mail or telephone that you have received this communication in error. Thank you for your cooperation.

From: "Kling, Kyle" <klingk@charlottesville.gov> Date: Wednesday, May 12, 2021 at 3:34 PM

To: Hal Brownfield CCIM <hal@brownfieldrealty.com>

**Cc:** Amy Samberg <asamberg@rkk.com>, Owen Peery <opeery@rkk.com>, Gilbert López <gtlopez10@gmail.com>, John Ornelas <johnornelas88@gmail.com>, Lorie Craddock

<lorie.craddock@gmail.com>, Michael Manto <skymike40@aol.com>

Subject: RE: Fontaine Ave Streetscape Project

Currently we do not have anything in our plans that will restrict or prohibit left hand turning movements into and out of the property.

From: Hal Brownfield <hal@brownfieldrealty.com>

**Sent:** Wednesday, May 12, 2021 3:14 PM **To:** Kling, Kyle <klingk@charlottesville.gov>

**Cc:** Amy Samberg <asamberg@rkk.com>; Owen Peery <opeery@rkk.com>; Gilbert López <gtlopez10@gmail.com>; John Ornelas <johnornelas88@gmail.com>; Lorie Craddock <lorie.craddock@gmail.com>; Michael Manto

<skymike40@aol.com>

Subject: Re: Fontaine Ave Streetscape Project

**WARNING:** This email has originated from **outside of the organization**. Do not click links or open attachments unless you recognize the sender and know the content is safe.

#### Kyle

I have one question so far on this. I am sure that Guadalajara, Atlas Coffee or I will have more.

As you may or may not be aware, our <u>only</u> access is from Fontaine. Our neighbor closed off our verbal agreement access from the rear when he purchased that property many years ago. Is there anything in your plan that would prohibit a left turn in/left turn out of our property?

Thank you

Hal Brownfield, CCIM Brownfield Realty & Investment, Inc. Commercial Real Estate Brokers Post Office Box 7886 Charlottesville, VA 22906

(office) 434-971-5830 (fax) 434-977-5246

Please note that our address has changed to Post Office Box 7886, Charlottesville, VA 22906

Licensed as a Real Estate Broker in the Commonwealth of Virginia

Please DO NOT read, copy or disseminate this communication unless you are the intended addressee. This e-mail communication contains confidential and/or privileged information intended only for the addressee. If you have received this communication in error, please notify me immediately via e-mail or telephone that you have received this communication in error. Thank you for your cooperation.

From: "Kling, Kyle" < klingk@charlottesville.gov>

Date: Tuesday, April 27, 2021 at 1:47 PM

To: Hal Brownfield CCIM <hal@brownfieldrealty.com>

**Cc:** Amy Samberg <a href="mailto:asamberg@rkk.com">asamberg@rkk.com</a>>, Owen Peery <a href="mailto:opeery@rkk.com">opeery@rkk.com</a>>

Subject: RE: Fontaine Ave Streetscape Project

Good Afternoon Hal.

Thanks for reaching out in regards to the Fontaine Ave. Streetscape Project. Paul's assumption is correct that you should have received similar written correspondence. The first notice was sent via certified mail on April 16<sup>th</sup> to the addressed list below. A second correspondence was sent to directly to the property at 2206 Fontaine Ave on April 19<sup>th</sup>.

VAPARC, LLC P O BOX 7861 CHARLOTTESVILLE VA As we discussed last fall, I do envision there to still be impacts to your property at 2206 Fontaine Avenue as a result of this project. I have attached a copy of the latest plan sheets for your reference. Information pertaining to the impacts can be found on pages 1 & 6-8 of the attachment. A summary of the anticipated impacts are also detailed below.

#### Summary of Impacts:

Due to the addition of a bicycle lane and expanded sidewalks, proposed improvements will encroach into your property. Currently, the anticipated impacts to your property at includes 590 square feet in Fee Taking Right of Way, as well as 123 square feet in Temporary Construction Easement (TCE). As we discussed in the field this looks to encompass all of the first parking space closest to Fontaine Ave.

#### **Right of Way Process**

Additionally, I have provided a link below to the Guide for Property Owner and Tenants during land acquisition processes. Following the Public Hearing scheduled on May 12th, 2021 the Virginia Department of Transpiration and City of Charlottesville City Council will conduct a final review of the Right-of-Way Plans. If authorization is granted to proceed, you will be contacted by a Right of Way Agent to begin discussing the impacts your property and negotiating the terms of the land acquisition. This process in outlined in the attachment at the link below.

https://www.virginiadot.org/business/resources/Right of way/A Guide for Property Owners and Tenants.pdf

Upon review of this information, if you have any additional questions or would like to schedule a time to meet in person please feel free to contact me.

Best Regards,

Kyle Kling

Transportation Project Manager Department of Public Works City Hall, P.O. Box 911 Charlottesville, VA 22902 (O) - (434) 970 -3394 (C) - (330) 361 - 0906

-----Original Message-----

From: Hal Brownfield <a href="mailto:hal@brownfieldrealty.com">hal@brownfieldrealty.com</a>

Sent: Tuesday, April 27, 2021 6:01 AM
To: Kling, Kyle < klingk@charlottesville.gov >
Subject: FW: Fontaine Ave Streetscape Project

\*\* WARNING: This email has originated from outside of the organization. Do not click links or open attachments unless you recognize the sender and know the content is safe.\*\*

#### Hi Kyle

I just received this from Paul. He seems to think that I should have also received a notice from you but, so far, I have nothing.

Let me know if something important is happening to our property. This is by no way public knowledge, but I have had two (2) different parties both trying very hard to buy the property from us at an extremely attractive price, so we chose one and are in the final stages of being under contract to sell. I am concerned that any plans by the City to take a portion of our property could jeopardize our sale.

#### Thank you

Hal Brownfield, CCIM
Brownfield Realty & Investment, Inc.
Commercial Real Estate Brokers
Post Office Box 7886
Charlottesville, VA 22906

(office) 434-971-5830 (fax) 434-977-5246

Please note that our address has changed to Post Office Box 7886, Charlottesville, VA 22906

Licensed as a Real Estate Broker in the Commonwealth of Virginia

Please DO NOT read, copy or disseminate this communication unless you are the intended addressee. This e-mail communication contains confidential and/or privileged information intended only for the addressee. If you have received this communication in error, please notify me immediately via e-mail or telephone that you have received this communication in error. Thank you for your cooperation.

On 4/26/21, 4:25 PM, "Paul's Rental Properties" < <a href="mailto:prp.boukourakis@gmail.com">prp.boukourakis@gmail.com</a>> wrote:

Hi Hal,

Attached is the certified letter regarding the meeting on May 12th.

--

Paul's Rental Properties, LLC. P.O. Box 5738 Charlottesville, VA 22905 434-882-3539 P 434-295-5866 F

**From:** Kevin Fitzpatrick <fitzpatrickkm@gmail.com>

**Sent:** Friday, May 14, 2021 12:33 PM

To: Kling, Kyle

**Cc:** Mimi Fitzpatrick; Amy Samberg **Subject:** Re: Fontaine streetscaping project

**WARNING:** This email has originated from **outside of the organization**. Do not click links or open attachments unless you recognize the sender and know the content is safe.

Thanks, Kyle, great info.

We'll dive into this and circle back with any questions!

Kevin

On Fri, May 14, 2021 at 12:20 PM Kling, Kyle < klingk@charlottesville.gov > wrote:

Kevin,

Thanks for taking the time to reach out in regards to the Fontaine Streetscape project. I appreciate you letting me know about the changes in ownership, as I have tried to be proactive in my communications with property and business owners in that stretch of Fontaine. Lorie has been a member of the project steering committee to date. I can certainly look into having you involved in the future if she is turning the business over to you. Additionally, members of the design team met on site with the property owner, Hal Brownfield, in the fall of last year to discuss potential impacts. At this time, we do anticipate the location of the new sidewalk to encroach into the property further than it does today. I think the new sidewalk will likely be in the vicinity of where the first parking spot is located today (I know there are some planter boxes and seats in that area currently). I have attached a copy of the applicable plan sheets and aerial imagery that may give you a better understand of what the impacts may be. Upon review, if you would like to discuss this in further detail I'd be happy to set something up virtually or in the field.

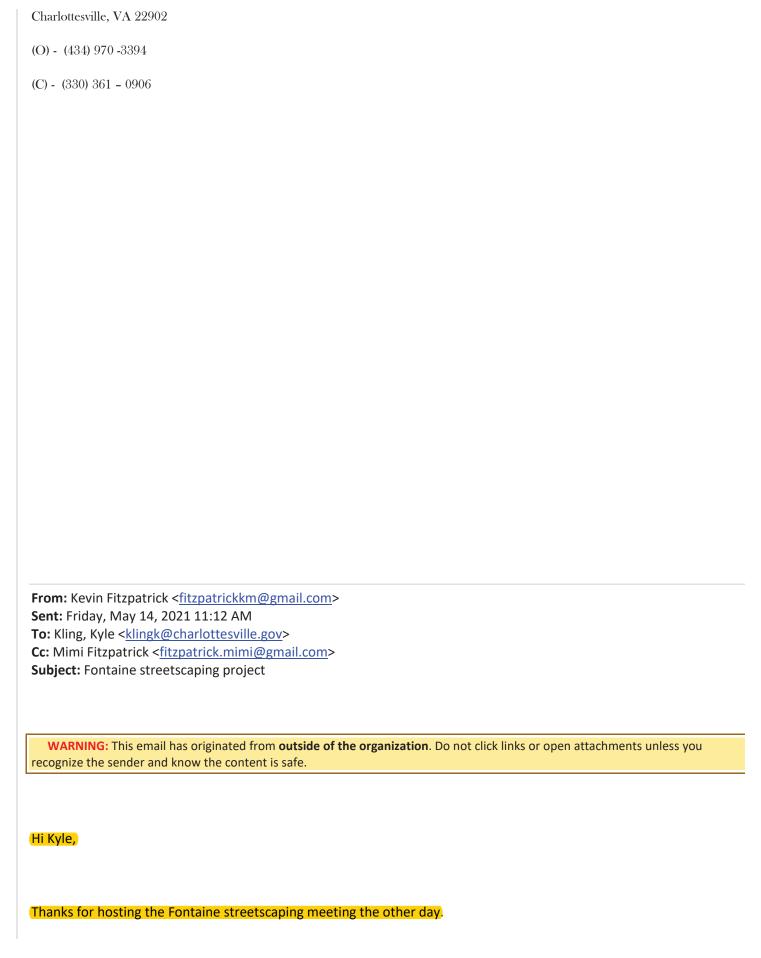
Best Regards,



Transportation Project Manager

Department of Public Works

City Hall, P.O. Box 911



My wife and I are in the process of taking over business operations at Atlas Coffee, with a scheduled close date of
6/30/21, and I wanted to reach out to make sure the two of us could be looped into future meetings or communication with business owners along that stretch of Fontaine
It will be completely turnkey as far as what the ownership change will look like for the coffee shopno changes in company name, signage, menu, construction, etc. at this time.
Please let me know if there are any upcoming meetings you're planning or if it would be helpful to have a quick call at some point to bring us up to speed beyond what the current owner, Lorie, has shared with us.
Some point to sing as up to speed beyond what the editent owner, Lone, has shared with as.
Thanks,
(Kevin)
Kevin Fitzpatrick
703-965-1502
fitzpatrickkm@gmail.com
Mimi Fitzpatrick
434-409-8661
fitzpatrick.mimi@gmail.com
P.S. We are also Fry's Spring residents, but our main interest in the project is the business impacts during construction.
The victor and also my a spring residents, but our main interest in the project is the business impacts during construction.

### **Amy Samberg**

> Department of Public Works

From: Paul's Rental Properties <prp.boukourakis@gmail.com> Sent: Thursday, May 13, 2021 4:59 PM To: Kling, Kyle Cc: Amy Samberg **Subject:** Re: Letter received for a meeting WARNING: This email has originated from outside of the organization. Do not click links or open attachments unless you recognize the sender and know the content is safe. Hi Kyle, Thanks for getting back to me. I will look for updates as they get put out about this project. I listened in on the meeting last night and honestly, I don't have any other concerns. Just the concern about parking spaces for 2208 Fontaine Ave and hopefully the design team can figure something out as a solution. Maybe horizontal or diagonal parking spaces instead of the current vertical ones? Something to at least allow 2-3 spots to remain up front. Many thanks for all your efforts and time! Sincerely, Paul's Rental Properties LLC On Thu, May 13, 2021 at 10:50 AM Kling, Kyle <klingk@charlottesville.gov> wrote: > Mary, > > > My apologies for the delayed response on this. I have received the letter and have passed it along to other members of the design team as well. We will be certain to document the concerns and respond in writing when we publish the written transcript for the Public Hearing. If you have any additional comments or concerns please feel free to pass those along. > > > Thanks, > > > > Kyle Kling > Transportation Project Manager

```
> City Hall, P.O. Box 911
> Charlottesville, VA 22902
> (O) - (434) 970 -3394
> (C) - (330) 361 - 0906
>
>
>
>
>
>
>
>
>
>
>
> From: Paul's Rental Properties <prp.boukourakis@gmail.com>
> Sent: Monday, May 10, 2021 11:15 AM
> To: Kling, Kyle <klingk@charlottesville.gov>
> Subject: Re: Letter received for a meeting
>
> ** WARNING: This email has originated from outside of the organization. Do not click links or open attachments unless
you recognize the sender and know the content is safe.**
>
>
> Good morning Kyle,
> Thank you for sending the plans. PRP, LLC mailed out a letter last
> week but I wanted to send it via e-mail as well, just in case it was
> not received yet. I wanted everything to be within the deadline for
> responding with concerns. I will make sure to log into the zoom
> meeting this week.
>
> Thanks,
> Mary Boukourakis
> PRP, LLC
>
> On Mon, Apr 26, 2021 at 9:47 AM Kling, Kyle <klingk@charlottesville.gov> wrote:
```

>>
> > Good Morning Mary,
>>
>>
>>
> > Thank you for reaching out in regards to the Fontaine Avenue Streetscape Project. As we discussed last fall, I do envision there to be some impacts to both of the properties at 2208 and 2210 Fontaine Ave as a result of this project. At this time, the design for the project along the frontage of both of your properties has not changed since our meeting.
>>
>>
>>
> > I have attached a copy of the latest plan sheets for your reference. Information pertaining to the impacts can be found on pages 1, and 6 of the attachment. I realize the plans are a bit difficult to read so I have provided an aerial image showing planned right of way and easement impacts as well as a narrative summary of the anticipated impacts below.
>>
>>
>>
> > Please note that the aerial overview reflects existing conditions on private properties, therefore the sign relocation and reconfiguration of any parking is not reflected. It is our intention to discuss these matters with you in greater detail once the Public Hearing is held and authorization is granted to begin the Right of Way Phase (more on this below).
>>
>> 
> > Summary of Impacts:
>>
> > Due to the addition of a bicycle lane and expanded sidewalks, proposed improvements will encroach into your properties.
>> >>
>>
>> Currently, the anticipated impacts to your property at 2210 include 27 square feet in Fee Taking Right of Way, as wel
as 151 square feet in Temporary Construction Easement (TCE). As you indicated in your correspondence the main impact to the property will be the relocation of the existing planter box and sign near the corner.
>>
>>
> > Currently, the anticipated impacts to your property at 2208 include 235 square feet in Fee Taking Right of Way, as well as 129 square feet in Temporary Construction Easement (TCE). These changes will likely result in the need to reconfigure the existing parking spaces in the front of the property.
>>
>>
>>
> > Right of Way Process
>>
> Additionally, I have provided a link below to the Guide for Property Owner and Tenants during land acquisition processes. Following the Public Hearing scheduled on May 12th, 2021 the Virginia Department of Transpiration and City of Charlottesville City Council will conduct a final review of the Right-of-Way Plans. If authorization is granted to proceed, you will be contacted by a Right of Way Agent to begin discussing the impacts your property and negotiating the terms of the land acquisition. This process in outlined in the attachment at the link below.
>>

>>

```
>> https://www.virginiadot.org/business/resources/Right of way/A Guide for Property Owners and Tenants.pdf
>>
>>
>>
>> Upon review of this information, if you have any additional questions or would like to schedule a time to meet in
person please feel free to contact me.
>>
>>
>>
>> Best Regards,
>>
>>
>>
>>
>>
> > Kyle Kling
>>
>> Transportation Project Manager
>>
>> Department of Public Works
>>
>> City Hall, P.O. Box 911
>>
>> Charlottesville, VA 22902
>> (O) - (434) 970 -3394
>>
>> (C) - (330) 361 - 0906
>>
>>
>>
>>
>>
>>
>>
>>
>>
>>
>>
>>
>>
>>
>>
>> -----Original Message-----
>>
>> From: Paul's Rental Properties <prp.boukourakis@gmail.com>
> > Sent: Friday, April 23, 2021 4:55 PM
>>
>> To: Kling, Kyle <klingk@charlottesville.gov>
>>
```

>>

>> Subject: Re: Letter received for a meeting
>>
>>
>>
>> ** WARNING: This email has originated from outside of the organization. Do not click links or open attachments
unless you recognize the sender and know the content is safe.**
>>
>>
>>
>>
>>
> <mark>&gt; Hi Kyle,</mark>
>>
>>>
>>
>> We last met at the properties 2208-2210 Fontaine Ave to get maps from you and discuss the impacts on our
property that the Fontaine Streetscape Project would have. During that meeting, we discussed that there would be
minimal disturbance to our 2210 Fontaine Ave property as only a bike lane would cut into our property and would
require relocation of the existing front signage. Now, for the 2208 Fontaine Ave property several ideas were thrown
around because you initially suggested that all of our front parking spaces would get taken up. We all left that meeting
with you saying new designs would be drafted to reduce the impact on that front parking lot, but we have not seen a
new designs.
>>
>>
>>
>> We recently received a letter dated April 16, 2021 mentioning the meeting on May 12, 2021 at 6pm. I have
registered for the meeting.
>>
>> However, the letter also states that we can contact you to receive plan sheets for the proposed right of way and
easement impacts to each property.
>>
>>
>>
>> Can you please send me the most updated plan sheets for 2208 and 2210 Fontaine Ave.
>>
>>
>>
>> Thanks!
>>
>> Mary Boukourakis
>>
> > Paul's Rental Properties LLC
>>
>>
>>
>> On Fri, Sep 18, 2020 at 10:05 AM Paul's Rental Properties <prp.boukourakis@gmail.com> wrote:</prp.boukourakis@gmail.com>
>>
>>>
>>
>>> Good morning Kyle,
>> > ·

<b>Sent:</b> Mor <b>To:</b> <u>contac</u>	is <nicholschrisw@gmail.com> nday, May 17, 2021 11:49 AM ct@fontainestreetscape.com lew Fontaine Streetscape Contact Form Entry</nicholschrisw@gmail.com>
<b>WARNIN</b> recognize t	NG: This email has originated from outside of the organization. Do not click links or open attachments unless you he sender and know the content is safe.
	Name
	Chris
	Email nicholschrisw@gmail.com
	2

# **Comment or Message**

I'm particularly interested in learning when ground breaking is scheduled as soon as that date is available. Thank you.

Sent from Fontaine Streetscape Project

Amy Samberg	
From: Sent: To: Subject:	Peter Ohlms <pohlms@gmail.com> Wednesday, May 19, 2021 1:50 PM Kling, Kyle Re: question about Fontaine comments</pohlms@gmail.com>
WARNING: This email ha	ns originated from <b>outside of the organization</b> . Do not click links or open attachments unless you now the content is safe.
Great, thanks!	
On Wed, May 19, 2021 a	t 1:44 PM Kling, Kyle < <u>klingk@charlottesville.gov</u> > wrote:
Peter,	

Thanks for following up on this. Yes I did receive a survey from you on 5/13. My apologies for not responding at that time. I have added the comments to the master list of public hearing comments and we will be sure to respond to these in our formal comment transcript. I will be certain to circulate that you once it is completed. In the meantime, if you have any further questions or comments please do not hesitate to let me know.

Thanks,



Transportation Project Manager

Department of Public Works

City Hall, P.O. Box 911

Charlottesville, VA 22902

(O) - (434) 970 -3394

(C) - (330) 361 - 0906

From: Peter Ohlms <pohlms@gmail.com> Sept: Wednesday, May 10, 2021 1:20 PM</pohlms@gmail.com>
Sent: Wednesday, May 19, 2021 1:30 PM  To: Kling, Kyle < klingk@charlottesville.gov >
Subject: question about Fontaine comments
WARNING: This email has originated from outside of the organization. Do not click links or open attachments unless you
recognize the sender and know the content is safe.
Kyle, can you confirm that a survey response I submitted last Wednesday after the Fontaine Streetscape
meeting was received? There was no confirmation page or email, so I wasn't sure what happened.
puge a summing the
Fig. 1,
<del></del>
<del></del>
<del></del>
<del></del>
(Peter)

#### Dear Mr. Kling,

Our office is in receipt of the attached notice regarding the upcoming Fontaine Avenue Streetscape Project in proximity to the property referenced above, occupied by the Every Day Shop and Cafe (our tenant). Realty Income is the owner of the above-referenced property.

We understand that the improvements needed along Fontaine Avenue may impact our property. At this time are there plans available which show the proposed impacts to our property? Will any right of way be required from the site, and if so what is the timing for the acquisition?

Any additional information you may have with respect to the project will be appreciated.

#### I look forward to your response.

#### Thank you,

#### **Jacqui Sigg**

Assistant, Right of Way, Condemnations, & Real Estate Realty Income Corporation (NYSE "O")
11995 El Camino Real | San Diego, CA 92130
www.realtyincome.com
(O) 858-284- 5235 (F) 858-724-3406





This email may contain material that is confidential, privileged and/or attorney work product for the sole use of the intended recipient. Any review, reliance or distribution by others or forwarding without express permission is strictly prohibited. If you are not the intended recipient, please contact the sender and delete all copies.

<b>Sent:</b> Mor <b>To:</b> <u>contac</u>	is <nicholschrisw@gmail.com> nday, May 17, 2021 11:49 AM ct@fontainestreetscape.com lew Fontaine Streetscape Contact Form Entry</nicholschrisw@gmail.com>
<b>WARNIN</b> recognize t	NG: This email has originated from outside of the organization. Do not click links or open attachments unless you he sender and know the content is safe.
	Name
	Chris
	Email nicholschrisw@gmail.com
	2

# **Comment or Message**

I'm particularly interested in learning when ground breaking is scheduled as soon as that date is available. Thank you.

Sent from Fontaine Streetscape Project

# **Amy Samberg**

Amy Samberg	
From: Sent: To: Subject:	Michael Callahan <mpcall20@gmail.com> Thursday, May 13, 2021 11:43 AM Kling, Kyle Re: New Fontaine Streetscape Contact Form Entry</mpcall20@gmail.com>
WARNING: This email has origin recognize the sender and know the	ated from <b>outside of the organization</b> . Do not click links or open attachments unless you content is safe.
	ent then is just do what you can to make that crossing safer/shorter. And if a bike box n approach could especially use one.
	AM Kling, Kyle < <u>klingk@charlottesville.gov</u> > wrote:
improvements wrapping in the	oproach to Maury/JPA is the end of the project on the eastern end. I do envision our ADA ramps on those approaches as well as well as any updates to crosswalks that are be making any physical improvements on the western leg of the intersection.
From: Michael Callahan <mpca Sent: Thursday, May 13, 2021 1 To: Kling, Kyle <klingk@charlot Subject: Re: New Fontaine Stre</klingk@charlot </mpca 	11:18 AM tesville.gov>
WARNING: This email has origing recognize the sender and know the	nated from <b>outside of the organization</b> . Do not click links or open attachments unless you e content is safe.
	comments were focused on the eastern terminus. What is the actual terminus of the roach to Maury/JPA and potential land configurations and crosswalks, etc within the

On Thu, May 13, 2021 at 11:14 AM Kling, Kyle < klingk@charlottesville.gov > wrote:

Mike,

Thanks for reaching out... We did receive your survey monkey response and will be certain to add it to the comment transcript for a formal response. In the meantime if you have any additional questions or comments please feel free to pass those along.

Best Regards,



Transportation Project Manager

Department of Public Works

City Hall, P.O. Box 911

Charlottesville, VA 22902

(O) - (434) 970 -3394

(C) - (330) 361 - 0906

From: Mike Callahan < <a href="mpcall20@gmail.com">mpcall20@gmail.com</a>>
Sent: Thursday, May 13, 2021 10:59 AM

To: <a href="mailto:contact@fontainestreetscape.com">contact@fontainestreetscape.com</a>

**Subject:** New Fontaine Streetscape Contact Form Entry

**WARNING:** This email has originated from **outside of the organization**. Do not click links or open attachments unless you recognize the sender and know the content is safe.

Name	
n 4:1 O I	
Mike Cal	lanan
Email	
mpcall20	D@gmail.com
	nt or Message
Commer	it of Message
Hi, I just Survey, k let me kı	submitted some comments for the design public hearing via the Survey Monke but I am not sure it went through. If you don't see my responses, can you please now? Overall, great work. Really like the design. I just had a couple ideas, ly for the Fontaine/Maury/JPA intersection.
Hi, I just Survey, k let me kı	submitted some comments for the design public hearing via the Survey Monke but I am not sure it went through. If you don't see my responses, can you pleas now? Overall, great work. Really like the design. I just had a couple ideas, ly for the Fontaine/Maury/JPA intersection.

Sent from Fontaine Streetscape Project